
This is a reproduction of a library book that was digitized by Google as part of an ongoing effort to preserve the information in books and make it universally accessible.






https://books.google.com











\_\_\_\_



Digitized by Google

Digitized by Google

•



. • ~ Digitized by Google



Digitized by Google

#### OTHER BOOKS

#### BY

## DR. WILLARD ROUSE JILLSON

#### GEOLOGY

Oil and Gas Resources of Kentucky, 1919. Geology and Coals of Stinking Creek, 1919. Contributions to Kentucky Geology, 1920. Economic Papers on Kentucky Geology, 1921. Production of Eastern Kentucky Grude Oils, 1921. The Sixth Geological Survey, 1921. Oil Field Strattgraphy of Kentucky, 1922. Conservation of Natural Gas in Kentucky, 1922. Geological Research in Kentucky, 1923. New Oil Pools of Kentucky, 1923. Mineral Resources of Kentucky, 1923.

#### HISTORY

The Coal Industry in Kentucky, 1922. BIOGRAPHY

Edwin P. Morrow-Kentuckian, 1922.

VERSE Songs and Satires, 1920.

Digitized by Google

# THE BIG SANDY VALLEY

.

,

.




. .

Digitized by Google

•

•

Digitized by Google



This view on the Levisa Fork a few miles above Prestonsburg in Floyd County shows the river and the valley as it appeared during the period of settlement.

THE BEAUTIFUL BIG SANDY

Digitized by Google

# THE

# **BIG SANDY VALLEY**

A Regional History Prior to the Year 1850

BY

WILLARD ROUSE JILLSON, Sc. D. State Geologist of Kentucky

Member of the American Historical Association Kentucky State Historical Society The Filson Club



Boone Day Address, 1922 Kentucky State Historical Society

JOHN P. MORTON & COMPANY incorporated Louisville, Kentucky

#### 1923

Digitized by Google

Copyrighted 1923 by WILLARD ROUSE JILLSON

All Rights Reserved

Digitized by Google

Dedicated to BIG SANDIANS Everywhere

•

٠



Digitized by Google

History - Sout	cheran
wahr	
2-5-24	
9796	CONTENTS

Page
Dedication5
Contents 7
Illustrations 8
Preface 9
CHAPTER I
The Wilderness 15
CHAPTER II
First Explorations 37
CHAPTER III
Border Warfare 58
CHAPTER IV
Log Cabin Struggle75
CHAPTER V
Religious Development103
CHAPTER VI
Social and Economic Expansion114
Appendix A, B, C, D, E and F141
Bibliography154
Index

# **ILLUSTRATIONS**

•

	Page
1.	The Beautiful Big SandyFrontispiece
2.	The "Breaks of Sandy" 22
3.	"The Cumberland Plateau" 32
4.	The Rugged Elkhorn48
5.	An Old Grist Mill 56
6.	The "Pound Gap"64
7.	Some Big Sandy Coverlet Patterns 76
8.	An Old Time View of Prestonsburg 84
9.	An Old Time Mountain Home
10.	The Pound Gap Trail
11.	A Household Duty106
12.	Making Hand "Grits"112
13.	Map of the Big Sandy Valley116
14.	"Whip Sawing" Timber122
15.	The "Graham Castle"128
16.	The Upper Big Sandy136
17.	A Big Sandy Cemetery142
18.	The First Map of Prestonsburg150

Digitized by Google

## PREFACE

W HILE there are several very good general histories of Kentucky, the number of regional histories is small indeed. Several of the general Kentucky histories are in effect little more than histories of the Bluegrass and Ohio River country held together by a slender thread of centralized political adventure. None of the Kentucky histories treat of the "mountain" or eastern portion of Kentucky adequately. Some of them scarcely mention it.

No real history of the Big Sandy has ever been written, although one or two biographical sketch books loosely bound together by a train of inaccurate historical generalities have been presented. In the preparation of this work a great many sources have been examined, including those listed in the attached bibliography. These latter titles were reviewed in considerable detail, and in some few instances lightly excerpted. The principal part of the subject matter of these pages was given as the "Boone Day" address, June 7, 1922, before the Kentucky State Historical Society, in Frankfort, Ky. This was later published in the September, 1922, number of the "Register," since when it has been completely revised and greatly expanded.

It will be noted that this history covers the geological, prehistorical and pioneering period of the Big Sandy Valley. The account ends with the year 1850. It is essentially, therefore, a "log cabin history" of this portion of eastern Kentucky. A serious attempt has been made in the choice of the subject matter and illustrations to avoid references or comparison to the Big Sandy Valley of to-day, an accurate account of which would form so vivid a contrast with that contained within these covers.

Critics may point out that this history lacks much in the way of local and personal tradition and incident. This is indeed true. Biographical material—available at every hand—has been purposely withheld. Volumes of this character, exhaling a somewhat mercenary flavor, are met with all too frequently. The attempt has been made to hold to the truth as it was found, thus producing a book documentarily correct rather than traditionally so.

As these last pages go to the publisher, the writer feels, with deep sincerity, that only a part of the story of the early days in the Big Sandy Valley has been told. A lifetime, instead of a few short busy years, might well have been spent in collecting the data that could be made available. If, with its many imperfections, a thoughtful perusal of this little book shall give a faithful picture of the heroic past in the Big Sandy Valley, and at the same time inspire the writing of a fuller and up-to-date account of the region, it will have served its purpose well.

Julian

Frankfort, Kentucky. March 15, 1923.

Digitized by Google

Digitized by Google

•

# THE BIG SANDY VALLEY

Digitized by Google



-

## CHAPTER I

# THE WILDERNESS

Last of the great natural provinces of Kentucky to be wrested by the pioneer from the savage Shawnee and Cherokee, the Big Sandy Valley region is literally an unexplored treasure-trove of documentary history and romantic tradition. Out of the age-old darkness and mystery of an unpeopled wilderness, down through the dawn of prehistoric times to the days of our grandfathers, runs the continuous thread of a story of stirring adventure and noble sacrifice. In the flight of the unnumbered years the occasional and indistinct forest trail became a well-defined path, and then a public road. Canebrake and natural meadow gave way before the advancing fields of golden corn, and idle mountain streams lilting along from their craggy sources came to take up their burden of industry at many an improvised splash dam and old log mill. The subdued, half-hidden smudge of the dusky savage, faintly painted against the forest wall, became in time the welcoming hearth fire of the hardy homesteader. Herds of cattle and sheep replaced the wild, nomadic buffalo, and close to the confluence of the larger streams, outlying stations and rude log forts, hastily raised by the hands of daring scouts, grew into settlements and towns with a thriving industry based upon the rich forest, agricultural, and mineral wealth of the region. At last the painted aborigine departed; his favorite hunting ground usurped and turned to nobler ends, there came to stand in his heritage a conquering race of almost pure Anglo-Saxon blood which, as the years have passed, has concerned itself, not so much with the heroic deeds of its fathers as with the absorbing problems of an extended civilization, conscious of its growing importance in the social and economic fabric of the Commonwealth.

### GEOLOGIC HISTORY

Situated in the easternmost part of Kentucky, the Big Sandy Valley is an integral part of the Southern Appalachians. It reaches northward from the Cumberland Mountains on the southeast through a broad, maturely dissected region known as the Cumberland Plateau to the low lands along the Ohio River. The valley of the Big Sandy, including those parts which lie in Virginia and West Virginia, comprises an area of 4,182 square miles. It is a unit within the Southern Appalachian coal field, its rocks being composed of sandstones, shales, coals, and a few thin limestones, all of Pennsylvanian age. These sediments are referable in ascending order to the Pottsville, Conemaugh and Allegheny formations, or the productive Coal Measures.

A single outcrop of limited extent which takes exception to the above statement, is found on the north flank of Pine Mountain, in Pike and Letcher, from the "Breaks of Sandy" to "Pound Gap," where limestones, sandstones, and shales of the Mississippian and Devonian age have been exposed by the Pine Mountain thrust fault. These formations are not coal bearing. The surface rocks in the Big Sandy region are composed of sediments deposited in shallow water. The occurrence of the numerous coal seams indicates that in the far off Coal Measure time this area was one which bordered closely upon a brackish water embayment, perhaps of the lagoon type. For countless ages, Pennsylvanian sediments continued to be deposited in this region until they reached. in the southeast, the enormous thickness of 3,000 to 5,000 feet.

As the Pennsylvanian (Coal Measure) period drew to a close through crustal movements initiated by the oncoming Appalachian Revolution, emergence took place in the upper Big Sandy Valley and some contiguous regions. The uplift marked the birth struggles of a broad interior continental area which was later to enclose all of Kentucky. The new land lay about 100 miles to the southeast of the old Cincinnati Island—the Bluegrass region of central Kentucky which had existed in insular figure at various intervals from the Middle Ordovician (Trenton) period. Emergence and erosion, depression and sedimentation in cyclic sequence with a positive uplift throughout the latter part of the Paleozoic era, had given it a well defined physical relief with which to face the emergent Coal Measures of the Southeast.

Coincident with the uplift of the region now occupied by the upper Big Sandy, erosion began, the waters flowing generally to the north and northwest over a widening plain. The highest points or headwaters at this early time were undoubtedly within the western portions of the States of Virginia, North Carolina, and eastern Tennessee. Topographically the headwaters region of the Big Sandy River, as we know it to-day, was then a part of a broad lowland backed by a sinking hill and mountain country to the southeast, known as the "Lost Appalachia," a large elongated continental body of Paleozoic times, the central axis of which was about coincident with the Piedmont belt, and extended to a distant, though undefined eastern boundary in the Atlantic. Its known northern limits were in Newfoundland, while by the way of Florida and the West Indies it connected with South America.

The rising interior lowland faced a great shallow inland sea on the northwest. An arm of this sea occupied a portion of Kentucky, and covered in particular that region which is known as the western border of the Eastern Coal Field. Shore marshes, inland swamps, and a few small lakes occupying slight depressions formed during Coal Measure time were characteristic figures of the landscape. All of the newly exposed strata were soft and unconsolidated. Nowhere in the Big Sandy Valley, then taking form, were there any high eleva-The boundaries of all drainage areas tions. were poorly defined. A vegetation closely resembling that of the Coal Measures covered the lowlands, but the highlands to the southeast were probably more or less barren, due to low temperatures, an inconstant moisture, and thin soil.

Along the Kentucky-Virginia line the Pine Mountain was slowly taking anticlinal figure, but in the soft surface sediments of that period its structural outline was at first but slightly reflected in the topography if at all. The major drainage crossed this embryo mountain of elevation at the "Breaks of Sandy" and at the Pound Gap without difficulty. Minor streams also undoubtedly crossed it at many a point long since effaced by the tireless hand of erosion. Ages passed. The Pine Mountain fold grew in figure as pressures exerted by the mountain-making forces in the southeast continued. Finally it became an overturned anticline and then by two distinct movements was thrust faulted to the northwest a total distance of several miles. In the course of these great dynamics, the great Russell Fork fault, to which the river by that name in Dickenson and Buchanan Counties, Virginia, became consequent, was developed. As these crustal changes approached completion, a new drainage pattern in the western headwaters of the Big Sandy slowly adjusted itself. A score or more of streams which had originally crossed the Pine Mountain region and had been beheaded during that great uplift were turned back upon themselves or otherwise diverted to form Elkhorn Creek and the Pound River.

Up to this time the Tug and Levisa Forks were undoubtedly separate streams emptying

20

into the elongated Northeast-Southwest upper Pennsylvanian embayment of eastern Kentucky. At first little more than creeks they gradually extended their lower courses to the northwest as the Appalachian uplift continued. In due course, as the semi-marine waters receded, these streams grew to be rivers of large figure. The Levisa Fork of the Big Sandy River extended its lower course to the northwest until it encountered the Paint Creek Uplift then in progress of emergence in Johnson, Morgan, Magoffin, Lawrence, and Floyd Counties. This relatively small structural feature occupied at the time an insular and strategic position. Tt. exhibited an independent and somewhat radial drainage.

In due course the Paint Creek Uplift contributed a part of its drainage to the Levisa Fork, and shunted the major stream to the northeast. The result was the juncture of the Levisa and Tug Forks and the formation during the early Permian of the infant Big Sandy River. The period was unique. The entire State stood for the first time in all geological history a unit land area. River systems were taking figure everywhere. The new major stream of far eastern Kentucky was similar in its geographic character to the Big Sandy of to-day, but because of its youth it lacked the present closely meandering and deeply intrenched characteristic, except at the "Breaks of Sandy." At this point the present thousandfoot gorge was in progress of formation with the recession of the ancient Russell Fork Falls, which was probably one or two hundred feet high when it broke over the uplifted Pottsville conglomerates of Pine Mountain.

In the course of Mesozoic time the original headwaters of the Big Sandy were gradually reduced in area by the transverse piratical advances of the headwaters of the Clinch and Blue Stone rivers. These streams extended their main headwaters along favorable structural lines which were developed during the early period of Appalachian Mountain making. Compensating itself for these remote headwaters losses, the Big Sandy at the same time, and later well through the Cenozoic era, played thief with the drainage of some of its neighbors in both its upper and lower courses. The headwaters of the North Fork of the Kentucky River south of Pine Mountain were diverted to the Pound Fork of the Big Sandy during the folding which resulted in the elevation of this great mountain range. The Pound Gap was left as a record of the modification. Further



Where the Russell Fork of the Big Sandy River crosses the Fine Mountain-the Kentucky-Virginia State line-it has cut a gorge in the Pottsville conglomeratic sandstones 1,000 feet deep.

Digitized by Google



 down, the Levisa Fork near Prestonsburg extended the upper waters of Right Middle Creek, thus effecting the capture of a part of the Burning Fork of the Licking. As a result creek waters which originally flowed to the northwest were reversed to the southeast. One of the most notable of these several piracies is that of upper Paint Creek—the old Elk Fork of the Licking River. In effecting this gigantic piracy the Levisa Fork added not less than 100 square miles to the drainage area of the Big Sandy River.

Had it not been for the occurrence of the extraordinary uplift in the Paint Creek region during these early Post-Pottsville times, the Levisa River would most certainly have been the principal headwaters fork of the Licking. The Big Sandy, greatly reduced in size, would have been confined to the Tug Fork and its tributaries. These geological facts are worthy of serious consideration, for the early deflection of this stream from its intended course has had a permanent effect on eastern Kentucky. If the Levisa River had not been thwarted in its attempt to join the Licking, waters now passing through the "Breaks of Sandy" would have first mingled with those of the Ohio at Cincinnati. A high barrier ridge would have effectively separated Paintsville and all upriver points from Louisa, and the Ohio at Catlettsburg and Ashland; and all subsequent history for this broad region of eastern Kentucky would have been vastly different from that which has been recorded.

As the regional uplift continued, and the drainage of the Big Sandy River and its tributaries perfected itself, the first soft sediments were worn away, leaving the harder underlying rocks exposed. At the same time a flora transitional between that of the Coal Measure period and that which we know to-day came to take its place over the newly carved low hills and broad valleys. Through the succession of the ages, while a well rounded cycle of slowly changing climates perpetuated itself, hundreds. perhaps thousands, of feet of loose and semiconsolidated sediments were removed by the streams tributary to the Big Sandy River. As Mesozoic time sped on, the mother river and its numerous progeny of creeks and branches became old. The intervening hills and plateaus which were born of the Post-Paleozoic uplift gradually melted away. The Pine Mountain, the only ridge of structural elevation in the Valley, alone remained following this long beveling process as an outstanding topographic feature.

Digitized by Google

A broadly meandering habit slowly fixed itself on the Big Sandy and its larger creeks. presaging the advent of the Cretaceous period and regional peneplaination. Shortly following the beginning of Cenozoic time widespread uplift again took place. This resulted in the rejuvenation of the entire Big Sandy drainage system and brought about the entrenchment of the streams in their now well defined meanders. During this vast lapse of time, an old and grotesque group of reptiles and amphibia arose, occupied and dominated the land, and then departed. Coincident with their decline, came the first birds, the early mammals, and the ancestral broad-leafed plants and trees.

Gradually, as the innumerable seasons came and went, the figure of the hills and the streams became much the same as it is to-day. Then there was ushered in the last great cold period, which brought down high walls of glacier ice into the Ohio Valley. With it, for a time at least, an arctic fauna and flora came to possess the Big Sandy Valley, as it did all of eastern Kentucky. In the fiord-like waters of the lower Big Sandy icebergs broken from this great continental glacier carrying igneous pebbles of Canadian origin floated many miles south of Louisa before they melted and disappeared. When later, in the course of time, the ice finally disappeared, the various species of animals and plants known to us to-day, and others not distantly related, gradually migrated and took possession of the land. In the interim between the first uplift of this region and the present there had passed away the entire Mesozoic and Cenozoic eras, a lapse of time so great as to preclude accurate determination, but probably not less than fifty million years, and possibly much longer. During all this time the Big Sandy Valley had been a land area.

#### PREHISTORIC MAN

With the retreat of glaciation, there was ushered in the latter part of the Pleistocene period, during which an equitable climate brought into the Big Sandy Valley a flora and fauna which, with the exception of domesticated animals and man, has been designated as native. Who can adequately describe the awe-inspiring silences of this great hill and mountain region into which no human foot had as yet penetrated? Nature played her hand in the open. Forest animals, except for their natural enemies, felt no fear, and throughout the countless days and nights, as became their habit, sought out their

26

food and their mates, unconscious of coming disaster in the slow but certain migration eastward across the North American continent of the nomadic aborigine.

At length in the fulfillment of the years man came, not as a queer, contorted, grotesque race of low humans, but as a rather high paleolithic ancestor of the Indian which we know as of yesterday. The first inhabitants of the Big Sandy Valley, like those of the central portion of the State to whom they were closely related, were sturdy, copper-colored tribesmen, possibly the ancestors of the Cherokee Indians.<sup>1</sup> These "Mound Builders," as they have come to be called, were essentially an agricultural people. dependent upon the soil for their chief food supply. They probably made their first entrance into Kentucky and the Big Sandy Valley about two thousand years ago. That they were largely agricultural is indicated by their remains which, in the form of mounds, tumuli and other earth works used for burying grounds, fortifications, and ceremonial purposes,<sup>2</sup> are always found in the region of good soil. There was, however, no great difference in the game found in such regions and that of the more sterile or rocky sections.

Of the many mounds that have been found in the Big Sandy Valley, the five discovered above the mouth of Paint Creek in the Big Sandy bottom are probably the most important. Excavations made in some of these during recent years have shown skeletons, arrowheads, stone axes, charcoal, and other paleolithic remains.<sup>3</sup> Farther down on the Big Sandy about its mouth, and in the Ohio River bottoms adjacent, there have been located from time to time a number of mounds from which have been taken several skeletons and many crude native utensils. The same region has also been so prolific in its production of human skeleton material as to indicate that it may have been a prehistoric battle-ground.<sup>4</sup>

With the advent of the buffalo into the eastern United States and Kentucky about the year 1000 A. D., a great change came over the Mound Builder. The necessity of tilling the soil to secure his living became less and less important. The prolific development of the buffalo, the ease with which it was captured, and the bounteous supply of food it provided, turned the thoughts of the industrious ancestral Plains Indian from agricultural pursuits to those of the chase. The inherent blood-loving characteristic of the savage came to dominate him, as the practice of stalking and killing game for food developed. In the end there came to exist a group of warlike tribes in the eastern United States, which gradually forced its way into each agricultural recess occupied by the peace-loving Mound Builder, and finally exterminated him.

# Advent of the Indian

With the passing of the Mound Builders, permanent human occupation of the Big Sandy Valley ceased for several hundred years. When the first explorers came, they found this region crossed by many a well defined trail, the favorite hunting-ground of strong and constantly warring Indian tribes, chief among which were the Shawnees and Cherokees. Later the Mingos and Delawares also joined their neighbors and came into this territory.

The Indians knew the Big Sandy River as the Totera, or Toteras, or Toteroy, as some of the Totero tribe had dwelt on it for a time. This tribe was also called the Shattaras. Sometimes the Indians pronounced the name so that it came to be Tateroy, Chateroi, or Chatarrawha. The name signified "river of sand bars."<sup>5</sup> It was known officially in New York and Canada as early as 1699 as the Big Sandy River of Virginia.<sup>6</sup> Hence in time, even though Dr. Thomas Walker, when he discovered it shortly after June 6, 1750, called it the Louisa River,<sup>7</sup> it became known as the Big Sandy River. The early maps name the river variously. The Nuremburg Map of 1756 names it "Gt. Sandy." Evans in 1755 marked it "Tottery or Big Sandy C." Later in 1776 Pownall on his map of North America called it the "Totteroy" River which, of course, meant "Big Sandy." But those tribes living at more remote points had quite a different name for the Big Sandy. The Miamis called it the "Wepepocone-cepewe," and the Delawares knew it as the "Sikea-cepe," meaning Salt Creek. The Shawnees knew the river by two names, "Mich-e-cho-be-ka-sepe," meaning the Mystery River; and "Me-tho-to-sepe," or the River of Many Buffalo. Of these two the first is the older name. The Wyandot Indians called the Big Sandy "Sees-ta-ye-an-da-wa," the Fire River, from the natural gas springs which burned along its course.<sup>9</sup>

The various tribes which made use of the Big Sandy Valley as a hunting-ground about the time of the first explorations by Englishmen had their villages to the north, principally in the State of Ohio, and to the south in the State of Tennessee. In their many excursions through the valley their hunting and scalping parties learned the best routes of travel, the lowest passes, and the most suitable fords. As a rule, they stayed away from the larger waters of the Tug and Levisa forks, choosing the rough, stony ridges and steep slopes in preference to the river bottoms, where frequent crossings were necessary, difficult, and dangerous. Their choice generally lay in the shallow creeks, where tracking was next to impossible, and the gradient low and easy. One principal trail passed down the ridges and small waters of the Tug Fork, and another down the headwaters of the Levisa Fork. Each of these main Big Sandy trails led through one of three passes into the headwaters of the Clinch River Valley. These were the gaps at the heads of the Levisa Fork, the Dry Fork, and the Tug River.<sup>10</sup> It is worth while to note that the main Indian trails of the Big Sandy Valley always crossed the higher mountain ridges at the lowest passes. Frequently they built in these gaps monuments of considerable height to scare away evil spirits, which they regarded as always present.

The highest and most important gap or "pass" wholly within the Big Sandy Valley,

known now as the "Pound Gap,"<sup>11</sup> but formerly as the "Sounding Gap," was frequently used by the Indians, and is richly associated with their lore and traditions. The "Breaks of Sandy," where the Russell Fork courses through the arched and faulted Pine Mountain and crosses the Virginia-Kentucky State line. was regarded with reverence and awe by the Shawnees and other tribes. It is the most striking water gap in the Big Sandy Valley, and its outstanding physical characteristic-a wild and rugged sandstone gorge 1,000 feet deep in many places—appealed strongly to the Indian's sense of the supernatural. The fact that the Pine Mountain was a great broken or faulted fold on the earth's crust, showing in outcrop on its northern flank Pennsylvanian and Mississippian sandstones, limestones, and shales which should normally have been thousands of feet below the surface of this region, was, of course, unknown to him. Yet the hollow sound which attends the tapping of many of the faulted, and hence suspended, ledges all along Pine Mountain, and particularly in the "Pound Gap," was clearly observed. It was his observation of this fact which resulted in the naming of this important gap as the "Sound Gap," "Pound Gap" being a corruption of this earlier title.



From the top of the Pine Mountain at a point near Shelby Gap an excellent view may be secured of the rugged hilltops of the upper Big Sandy Valley.

Digitized by Google

ł

\*

,

The occurrence of caves, many of which within the tilted Mississippian strata are small and labyrinthine, was also noted by the aborigine. The Shawnees have a tradition describing a great cave in the base of the Pine Mountain, near the "Breaks of Sandy," which is said to have extended over several miles. and from one side to the other.<sup>12</sup> During a great battle with the Cherokees and other tribes they claimed to have sequestered their women and children in this cave, but the exact location of it is not known, if indeed a cave of such size exists at all. Making due allowance for the enlargement of fancy over fact in tradition, there are many excellent geologic reasons for believing that no cave could possibly extend from the base of one side of the Pine Mountain to the other. Caves large enough to allow the entrance of a number of individual men undoubtedly exist, however, in this region, as do a large number of semi-closed "rockhouses" in the sandstone and limestone cliffs on the face of the mountain. Almost due south of Blue Head Knob on the north flank of the Pine Mountain at an altitude of about 2,250 feet there is a cave of considerable proportions which has been only partly explored. Another with the pit-like characteristics of

33

great depth is to be found near the Pound Gap. It is known as the "Lost Cave." But neither of these caves, though undoubtedly known to the savage, meet his legendary description of the great cave at the "Breaks of Sandy."

Although the Indians used the Big Sandy Valley as a hunting-ground, they frequently came into the region and situated themselves in more or less permanent camps for varying periods while engaged in their hunting and warring expeditions. The Shawnee warpath led up out of the Little Sandy Valley across the southwestern portion of Lawrence County into Johnson County over Mud Lick Creek. At the confluence of Little Mud Lick and Big Mud Lick, north of main Paint Creek, the Shawnees had an old village. Here in the bottomlands many Indian implements have been found. At an early day there were painted at this place on the clifted sandstones of the creek gorge a number of odd figures of buffalo and deer done in red and black colors. Various other undecipherable hieroglyphics also accompanied the drawings. All evidences of these primitive mural decorations have become entirely obliterated through natural weathering processes in the course of the last twenty-five or thirty years.13

In the vicinity of main Paint Creek early settlers found many of the large trees skinned of their bark with drawings of birds and animals done in red and black on the smooth undertrunk of the tree. About the lower waters of Paint Creek, situated generally on the higher hills, have been found a number of Indian graves.<sup>14</sup> A little farther down the Levisa Fork, about seven or eight miles above the juncture with the Tug River, there existed in early times an old Indian town on a small creek which entered the Big Sandy River from the west.<sup>15</sup> These may have been in part at least the remains of the Totera or Shattera villages or burial places. With the cunning and understanding of woodcraft possessed by his race, the Indian generally located his camps in the Big Sandy near the natural salt licks, where the buffalo, deer, and other animals might be easily stalked. This was the case on Mud Lick Creek, where an old salt lick, which gave the creek its name, existed a short distance above the old encampment. Other salt licks known and frequented by the Indians were found along the Big Sandy from its forks to the Ohio River, on the Tug Fork near Warfield, on Middle Creek, and on Beaver Creek.

#### NOTES TO CHAPTER I

<sup>1</sup>History of Pioneer Kentucky. Cotterill, p. 38.

<sup>2</sup> Kentucky, A Pioneer Commonwealth. Shaler, p. 46.

<sup>3</sup> The Founding of Harman's Station. Connelley, pp. 54-55.

<sup>4</sup> The Big Sandy Valley. Ely, pp. 458-459.

<sup>5</sup> First Report, Department of Archives and History of West Virginia, Vol. I, p. 252.

<sup>6</sup> History of Kentucky. Kerr, Vol. I, p. 9.

<sup>7</sup> First Explorations of Kentucky (Walker's Journal). Johnston, pp. 67 and 70.

<sup>8</sup> The Wilderness Road. Speed, pp. 71-72.

<sup>9</sup> History of Kentucky. Kerr, Vol. 1, p. 12.

<sup>10</sup> History of Southwest Virginia. Summers, p. 28. Also The Kentucky Mountains. Verhoeff, pp. 67 and 70. Also History of Tazewell County and Southwest Virginia. Pendleton, pp. 269, 273, 277.

<sup>11</sup> Altitude, 2,407 feet above sea level, Pound Quadrangle, U. S. G. S. Topog. Atlas.

<sup>12</sup> History of Kentucky. Kerr, pp. 128-129.

<sup>13</sup> Founding of Harman's Station. Connelley, pp. 50-54.

<sup>14</sup> Founding of Harman's Station. Connelley, pp. 54-55.

Digitized by Google

<sup>15</sup> Kentucky Land Grant Book 16, p. 465. Land Office, Frankfort, Ky.

#### CHAPTER II

# FIRST EXPLORATIONS

#### (1674-1775)

The latter part of the seventeenth century witnessed a notable movement of western interior exploration in North America. As early as 1669, the great LaSalle with a few intrepid followers had left the security of the old French settlements of Montreal and Quebec on the St. Lawrence, and had plunged into the then unknown and savage-infested wilderness of central and western New York, and the region about the Great Lakes.<sup>1</sup> LaSalle's hope was a short route to China. A few years later, in 1673, began that notable voyage of discovery which gave to the wondering world the first definite knowledge of the broad, fertile Mississippi Valley, and built an enduring fame for Father James Marquette and his companion, Louis Joliet.

About the same time Englishmen from the old Crown colony of Virginia under the patronage of Colonel Abraham Wood, whose frontier fort stood at tidewater on the James River, were toiling through the Appalachian and Blue Ridge mountains, also in search of a short trading route to the west. In the year 1671, Captain Thomas Batts and Robert Fallam had pushed their way over the great Appalachian divide and had discovered the middle waters of the Kanawha River in West Virginia.<sup>2</sup> They returned to the East flushed with their notable success, and Colonel Wood, sensing the possibilities of a companion tour of exploration, directed in a more southwesterly direction, sent out in 1673<sup>3</sup> James Needham and Gabriel Arthur, who made their way through to the headwaters of the Tennessee River.

Those who are familiar with the geography of the region under discussion, will see at once that the Big Sandy Valley was thus early circumscribed, but not penetrated, by white men. This situation persisted for many, many years. The physiographic configuration of the Southern Appalachians and its principal drainage which directed early explorations down the Kanawha, Ohio, and Tennessee River valleys, placed a bar before the exploration, settlement and development of the Big Sandy Valley as compared to those regions which adjoin it. For many years after the regions about it were settled, it continued to be an Indian huntingground and a place of savage despoliation.

# ARTHUR DISCOVERS KENTUCKY

It is notable that an accident resulted in the discovery of the Big Sandy Valley and Kentucky. Had this not happened, it is altogether probable that white men would not have set foot in this easternmost part of Kentucky until much later. In the late winter or early spring of 1674. Gabriel Arthur (who had remained with the Cherokees on the headwaters of the Tennessee as a hostage, following the death of James Needham at the hands of the Ocaneechee) took part in the warring expedition with a band of Cherokees directed against the Shawnee villages located on either side of the Ohio River at the month of the Scioto in the vicinity of the present site of Portsmouth. Passing over the headwaters of the Tennessee and down the New River, this band of warriors paid a visit to a related tribe of Moneton Indians on the main waters of the Kanawha. Following their friendly festivities they went three days out of their way to the west to take a "clap" at their ancient enemy, the Shawnee. To do this, they passed along the south shore of the Ohio, and crossed the Big Sandy River near its mouth, in order to gain a southern approach to the Shawnee village.

In accompanying these Cherokees, Gabriel Arthur unconsciously became the first white man to set foot in the Big Sandy Valley and Kentucky. Although it is true that his discovery and adventure in Kentucky did not result in opening up the country to the English colonists at once, there can be no doubt but that through Colonel Wood he contributed much information to residents of seaboard Virginia concerning "the back country." The story of his captivity by the Shawnees and his ultimate return to the Cherokees over a path which was either the Big Sandy or, what is more likely, the "Warriors' Trail," is a story of early exploratory hardship and adventure that has been rarely equaled.<sup>4</sup>

Three-quarters of a century later, in 1742, when western Kentucky and southern Ohio had become well known to the French through the explorations of Father Hennepin, LaSalle and Captain Tonti, a Virginia settler, John Peter Salley, journeyed by boat down the Kanawha, Ohio, and Mississippi Rivers.<sup>5</sup> He was accompanied by John Howard and his son, Josiah Howard, who came as explorers from the East. They represented themselves to Salley as carrying a commission from the Governor to travel westward as far as the Mississippi, and

Digitized by Google

to explore the country. They were to receive a large grant of land for this discovery. It was arranged that an equal share was to be given to each of the men who made the expedition. In passing down the Ohio they were the first white men to see from a boat the mouth of the Big Sandy, which at that time was an unexplored wilderness. Half a century later the route they had taken, but did not mark, became the great inland water highway of westward immigration. Salley and his party made their journey to New Orleans, experiencing no trouble with the Indians in the Ohio Valley, who at this time had not yet become extremely hostile to the English. On the Mississippi River the little party was captured by the French and sent to New Orleans, where they were afterward released.

# WORK OF WALKER AND GIST

Probably the most notable of the early explorers of the Big Sandy Valley was Dr. Thomas Walker, who with his party, after entering Kentucky through Cumberland Gap, proceeded in a circuitous route across the waters of the Cumberland, Kentucky, and Licking rivers. He came down and crossed the middle waters of the west fork of the Big

41

Sandy, spending the period from June 6 to June 19, 1750, in exploring the valley. His route, an Indian trail, led him down Paint Creek in Johnson County, across the Big Sandy and over the divide to the waters of the Tug Fork, which he followed to its source.<sup>6</sup> Dr. Walker was the man who named the west fork of the Big Sandy the Louisa River, this occurring, according to his journal, on Thursday, June 7, 1750.

During the early days of exploration and settlement, and indeed as late as 1835, this major stream went by the name of the Louisa River; but shortly thereafter it became corrupted into Levisa. which is now its official designation, though occasionally, even at the present. it is called the Louisa River. It is said that Levisa is a colloquialization of the two French words Le Visa, meaning the picture or design. Tradition has it that an early French trader,<sup>7</sup> whose own name has long since been forgotten, was prompted to name the Big Sandy River "Le Visa" because of the numerous Indian paintings of birds and beasts which he found on trees and rocks throughout the valley from Paint Creek to the headwaters. The story may seem an artful bit of fancy supported somewhat by fact, but "Levisa" is now the accepted name of the principal fork of the Big Sandy River, however it came about. On Mitchell's map of Kentucky and Tennessee, published in 1832, the two main headwater streams of the west fork of the Big Sandy River are named the Louisa Fork and the Russell Fork.

In 1751, Christopher Gist, in the exploratory employ of the Ohio Land Company, left the Shawnee villages at the mouth of the Scioto and came southward into Kentucky. Following the Warrior's and other trails and various water courses he finally reached the headwaters of the north fork of the Kentucky River which he was forced to ascend in order to cross the great topographic barrier of southeastern Kentucky-the Pine Mountain. On Monday. April 1, 1851, he finally crossed over from the Kentucky River to the head of Elkhorn Creek. northeastward flowing tributary of the я Russell Fork of the Big Sandy River and stood below "Pound Gap" of Pine Mountain. The finding of this important gap, of which he had no doubt already been advised by his Shawnee friends, is best told in his own language as set down in his journal:<sup>8</sup>

"Monday April 1—Set out the same Course about 20 M. Part of the Way we went along a Path up the Side of a little Creek, at the Head of which was a Gap in the Mountains, then our Path went down another Creek to a Lick where Blocks of Coal about 8 or 10 in: square lay upon the Surface of the Ground, here we killed a Bear and encamped." This encampment was on the north fork of the Pound River, a tributary of the Russell Fork in what is now Wise County, Virginia. It was evidently a great hunting-ground, for on the following day Gist killed a buffalo, and on the third day traversed "a small Creek on which was a large Warriors Camp that would contain 70 or 80 Warriors, their Captain's Name or Title was the Crane, as I knew by his Picture or Arms painted on a Tree."

This camp, it is now generally agreed, was Indian Creek, the middle fork of Pound River. Passing over the head of Indian Creek, possibly by "Indian Gap," Gist left the Big Sandy Valley and came down to the Clinch, up which he passed to the Blue Stone River, a tributary of the New River. The meagre details of his journal are sufficient to picture the natural ruggedness of this southwestern headwaters portion of the Big Sandy Valley and enable the reader to identify without doubt many of the points along the route which was actually traversed. Coal, the great mineral resource of this eastern portion of Kentucky, was frequently found, and we may assume used by this intrepid explorer. His specific reference to a path up either side of the Pine Mountain through the Pound Gap indicates that at this remote time, and who shall say how long previously, the Pound Gap, an ancient and abandoned stream course, was the principal pass in this region across the otherwise almost insurmountable Pine Mountain.

Dr. Walker and Captain Gist fortunately completed their explorations without molestation by the Indians, although their marauding activities in the middle of the eighteenth century, were widely extended. The Shawnee Indians and their allies in Ohio and Kentucky finally became so open in their hostility to the outlying and unprotected settlements of Virginia that the situation was unbearable. As an act of reprisal, Governor Dinwiddie ordered into the Big Sandy Valley a military movement, in 1756, that later became known as "the Sandy Creek expedition." It was designed to punish the Shawnee tribes, and to establish a well protected fort and trading post at the mouth of the Big Sandy. Although these results were not accomplished, the information

46

gained by Colonel Andrew Lewis and Colonel William Preston, respectively at the time a major and captain, was invaluable. Preston wrote in his journal: "The creek has been frequented by Indians both in traveling and in hunting on it, etc."<sup>9</sup> In later years, after Colonel Preston had become the surveyor and commander of the military forces of Fincastle County, he used his personally acquired information of the Big Sandy Valley to the greatest advantage in protecting the settlers in southwestern Virginia.

# SWIFT'S SILVER MINES

There is a tradition commonly found throughout the Big Sandy Valley and elsewhere in Eastern Kentucky and the adjacent Appalachian States of Pennsylvania, West Virginia, Virginia, Tennessee, and the Carolinas that an English gentleman of education and means, by the name of John Swift, came into this portion of Kentucky annually from 1760 to 1769 at the head of a composite company of Englishmen, Frenchmen, and Shawnee Indians for the purpose of operating certain silver mines. During the course of his movements and operations through eastern Kentucky he kept, it is asserted, a journal of his activities,


Digitized by Google

which in his old age came into the possession of a Mrs. Renfro of Bean's Station, in Eastern Tennessee. The movements of Swift and his companions were well known to his contemporaries, and so it developed, following his death, that many copies of his journal were made from time to time by those who sought to trace out his reported mines and caches of precious pig metal.

As might be expected, not one of these copies of Swift's Journal agree with any of the others. each apparently being an abbreviated interpretation of the original or some other copy. Of all of these, one copy, which belonged to Robert Alley,<sup>10</sup> a native of east Tennessee, but a resident of Johnson County, Kentucky, from 1859 to his death-about 1890, had the appearance of the original Swift document. Its completeness also favored Alley's contention that it was genuine. He refused to allow a complete copy of this journal to be made, but gave permission for the copying of certain portions, according to which it appears<sup>11</sup> that John Swift, accompanied by five men, named Hazlitt, Ireland, Blackburn, McClintock, and Staley, made their first preliminary journey into eastern Kentucky in the spring of 1860 to make arrangements to work silver mines supposed to be in that region.

They built a furnace and burned charcoal somewhere near the "Breaks of the Big Sandy" River, and then after proceeding southwestwardly along the base of Pine Mountain, where they made other mineral investigations, they returned to Alexandria, Virginia, on December 10, 1760. It appears that they had connections in Virginia with a gentleman by the name of Montgomery, who owned and operated sailing vessels to the Spanish seas and was further engaged in the work of engraving and cutting dies for the coinage of silver and gold, he being an expert in this trade, having formerly worked in the Royal Mint in the Tower of London.

Following a re-organization of the company along partnership lines, in which it appears there were fifteen participants, Swift took out a large pack train from Alexandria on the 25th of June, 1761, and following the Indian trails to the west arrived finally at the forks of the Big Sandy River, where the company was divided into two parties, one going to each of the locations selected during the previous year. Success attended this wilderness enterprise, and leaving some of the party to continue the development in Kentucky, Swift with some companions returned to the East, arriving at



Flowing to the northeast along the northern flank of Pine Mountain, Elkhorn Creek has a primitive beauty once common in the upper Big Sandy Valley.

# THE RUGGED ELKHORN

Digitized by Google

~

Alexandria on December 2, 1761. Here they found their vessels profitably returned from the Spanish seas, and after enlarging this portion of their enterprise by the purchase of five more ships, they returned to the interior in the last week of March in 1762, going by the way of Fort Pitt, where a large pack train was taken out.

On their arrival again at the forks of the Big Sandy River they cast lots to see who should go to the various points and work their properties. Continuing on separately they found that much had been accomplished during their absence, but that the men were discouraged with the living conditions in the Kentucky wilderness. After checking up all of their affairs in the Big Sandy Valley and elsewhere, Swift and some others returned to Virginia the 1st day of September, 1762, where again they ascertained a profitable shipping experience and made preparations for increasing their operations back of the Blue Ridge and Alleghenv Mountains in the wilderness of eastern Kentucky.

A further perusal of the principal statements contained in the Alley manuscript of John Swift discloses the fact that each succeeding year up to and including 1769, when it was finally determined to close down all operations and get out of the business, saw a virtual repetition of the operations of Swift and his associates as conducted from 1760 to 1762. The enterprise in which they were engaged, whatever it may actually have been, was carefully maintained and guarded at the time, and has remained a mystery down to the present. Reports of the existence of Swift's silver mines have been accredited to Johnson County, Floyd County, and Pike County in the Big Sandy Valley.

During the latter part of the eighteenth century and the first half of the nineteenth, many residents of the Big Sandy Valley and elsewhere devoted years of ceaseless labor and many thousands of dollars in an endeavor to find the exact location of the reported Swift silver mines, and though an occasional bar of silver or lead has been found in eastern Kentucky, no actual mines have ever been discovered. At several points in eastern Kentucky, however, in the Big Sandy, the Kentucky, and the Cumberland River valleys purported remains of old furnaces have been found, suggesting the operations of Europeans in this section of the State at an early date.

A review of all available data in connection with the traditions of the Swift silver mines, coupled with the geologic fact that silver mines in such fabulously paying quantities as the Swift mines are accredited to have been, have never been discovered yet in any part of the Appalachian coal field, much less in Kentucky, leads to the opinion that Swift's report was a great personal fabrication. It is held that these stories of silver mines were really invented to cover his operations while he and his fellows were engaged in the spurious minting of silver and gold bullion into English currency. The source of the crude precious metal of the counterfeiters was, of course, none other than their piratical sailing adventures on the Spanish seas.

If this interpretation is correct, it may well be, as the old tradition runs, that the mythical "great Shawnee Cave" near the "Breaks" in the Big Sandy Valley is a treasure house of silver and gold coins awaiting the coming of some unknown Aladdin. That Swift really had no silver mines in Kentucky is of little consequence as compared to the fact that he and his fellows formed a band of hardy and courageous explorers who repeatedly visited the Big Sandy Valley and eastern Kentucky prior to the Revolutionary War, and carried back to the civilization of the Atlantic Coast a diversified and accurate knowledge of that unknown western country which is now eastern Kentucky.

### THE WASHINGTON SURVEY

Colonel George Washington, who had seen much service in the French and Indian engagements west of the Appalachian Mountains, and was quite as well informed as any of the colonists of his time with respect to these new lands in the Ohio Valley, is believed by many to have made the first survey in the Big Sandy Valley, and probably in Kentucky. From 1767 to 1770 he was engaged in the exploration of the region adjoining the Ohio, the lower Kanawha, and the Big Sandy Rivers. During this period he is credited with having surveyed for one John Fry under the Proclamation of 1763 a tract of 2,084 acres located on both sides of the Big Sandy River, including the present townsite of Louisa. Whether Washington himself or a designated assistant made this Big Sandy survey may never be definitely proven, though much time and money have been expended in the attempt by historical organizations and interested individuals in Kentucky and elsewhere. The fact remains, despite a very considerable contrary proof, that

Digitized by Google

the surveyor, if indeed it were not Washington, marked this survey, which was a very accurate one, and on the beginning cornerstone cut the initials, G. W. The Honorable Richard Apperson, of Mt. Sterling, Kentucky, lately deceased, some years ago held the original patent to this Big Sandy tract. It was granted in 1792.<sup>12</sup> Mr. F. T. D. Wallace, long an honored resident of Louisa, has recently told the writer that he remembers the Washington-Fry Survey well, having been engaged in re-running it when a young man, at which time he saw the corners all marked as described.

### BOONE AND OTHER HUNTERS

While this survey in the lower part of the Big Sandy Valley was engaging the attention of Washington, it has recently been shown that Daniel Boone,<sup>13</sup> the popular hero of Kentucky discovery and settlement, in company with William Hill, spent the winter of 1767 and 1768 exploring, hunting and camping on the upper waters of the Big Sandy. Boone, who was in search of the rich land reported to be located in Kentucky, had crossed over the headwaters of the Big Sandy, and, somewhat discouraged by the rough nature of the country he encountered in what is now Pike and Floyd counties, went into camp at a salt lick located about ten miles west of Prestonsburg on Left Middle Creek. Game was plentiful, and all Boone and his companion had to do was to await at their little shack the coming of the deer and huffalo to lick the salt. Their discovery of this salt lick was of inestimable value to them, for with the scant supply of ammunition at their disposal, they were thus able to husband their stores and tide over the hard months of the enforced winter encampment. It is not at all improbable that this salt lick played an important part in saving the lives of both of these hardy woodsmen, and enabled Boone to return to the Yadkin, and later take part in the well known explorations led by Findley through Cumberland Gap into the Bluegrass region in 1769.

Although Boone had been in Kentucky, he did not know it. His recollections of that winter of 1767 spent in the rugged hills of what is now Floyd County were unpleasant. There can be no doubt but that many who otherwise would have come down to the headwaters of the Big Sandy through the passes well marked by the Indian trails (later known as the Tug, Dry Fork, and Levisa Fork gaps), were turned away by the advice of Boone, and his family


and their friends. Felix Walker, who with Captain Twetty and six others started in February, 1775, to explore the Leowvisay (Levisa) country (now Kentucky), met Colonel Richard Henderson negotiating his treaty at Watauga. After the treaty had been agreed upon, these explorers joined hands with Henderson and came over into the central portion of this State.<sup>14</sup> A real exploring and bear hunting party composed of William Thornton, James Fowler, and William Pittman, did, however, cross over from the Clinch River into the headwaters of the Big Sandy, and passing through Pound and Shelby gaps continued down Shelby Creek, thence over ridges to a stream where they discovered the old salt springs at the mouth of a small creek, which later took the name of Salt Lick Creek. Fowler. who was evidently an ardent and successful hunter, called the main stream of this region Beaver Creek,<sup>15</sup> and it has held the name ever since. The Thornton party did not cross the Levisa Fork of Big Sandy at all, but returned to Virginia unmindful of the rich bottom lands which they had so nearly penetrated. Tn March, 1796, William Thornton again came to this lick, accompanied by Philip Roberts, to secure salt for the settlements.

Toward the close of the eighteenth century the Big Sandy Valley had been sufficiently explored to allow a fairly accurate though general description of the region. Though the ways and means of securing information concerning the western country was for the most part indirect at the time, it is surprising how well done many of the descriptions were. Gilbert Imlay in 1797 says:<sup>16</sup> "Totteroy falls into the Ohio on the same side (as the Kanawha) and is passable with boats to the mountains. It is long, and has not many branches, interlocks with Red Creek, or Clinch's River (a branch of Cuttawa). It has below the mountains, especially for 15 miles from the mouth, very good land. And here is a visible effect of the difference of climate from the upper parts of Ohio. Here the long reed or Carolina cane grows in plenty, even upon the upland, and the severity of the winter does not kill them: so that travelers this way are not obliged to provide any winter support for their horses. And the same holds all the way down Ohio. especially on the southeast side to the Falls and thence on both sides."

#### NOTES TO CHAPTER II

<sup>1</sup> LaSalle and the Discovery of the Great West. Parkman, pp. 19-36.

Digitized by Google



Though most of the corn during the period of settlement was ground in hand and water mills, there were a few horse mills such as this on Abner Branch of Left Beaver Creek, Floyd County.

Digitized by Google



- 1

.

Digitized by Google

ł

<sup>2</sup> First Explorations of the Trans-Allegheny Region by the Virginians. Alvord & Bidgood, pp. 196-205.

<sup>8</sup> First Explorations of the Trans-Allegheny Region by the Virginians. Alvord & Bidgood, pp. 210-226.

<sup>4</sup> The Discovery of Kentucky. Jillson, Register of the Kentucky State Historical Society, Vol. 20, No. 59, pp. 117-129, May, 1922.

<sup>5</sup> First Report, Department of Archives and History of West Virginia. V. A. Lewis, Vol. I, pp. 156-158.

<sup>6</sup> First Explorations of Kentucky (Walker's Journal). Johnston, pp. 67-80.

7 Trans-Allegheny Pioneers. John P. Hale.

<sup>8</sup> Journal of Christopher Gist in "First Explorations of Kentucky." Johnston, p. 155.

<sup>9</sup> History of Tazewell County and Southwest Virginia. Pendleton, p. 218.

<sup>10</sup> History of Kentucky. Kerr, Vol. I, p. 130.

<sup>11</sup> History of Kentucky. Kerr, Vol. I, p. 131.

<sup>12</sup> L. C. Draper Manuscript, 5C 38. Personal letter from Richard Apperson, dated Mt. Sterling, Ky., May 29, 1854. Archives Wisconsin Historical Society; also History of Kentucky. Collins, Vol. 2, pp. 368 and 460. Also "On the Storied Ohio." Thwaites, p. 141. Also Early Western Travels. Thwaites, Vol. IV (footnote), p. 155. Also Scrapbook, Robertson, p. 271.

<sup>13</sup> First Explorations of Daniel Boone in Kentucky. Jillson, Register of the Kentucky State Historical Society, Vol. 20, No. 59, pp. 204-206, May, 1922. Also the Boone Family. Spraker, p. 73, 1922.

<sup>14</sup> The Wilderness Road. Speed, p. 31.

<sup>15</sup> History of Kentucky. Collins, Vol. II, pp. 237-238.

<sup>16</sup> A Topographical Description of the Western Territory of North America. Imlay, p. 116.

# CHAPTER III

# **BORDER WARFARE**

# (1750-1795)

Toward the middle of the eighteenth century the various Indian tribes occupying the Ohio. Tennessee, and Mississippi river valleys began to view with increasing alarm and sullen chagrin the growing pressure of the white settlers from the east. Time and again as they were forced to vacate and abandon forever their favorite and traditional hunting-grounds, the spirit of revenge arose within them. Thev were not long in recognizing the advancing English settler as a land thief, nor slow in retaliating with the same principle of outlawry, which at first consisted chiefly in plundering the whites for desirable military and domestic When the settler resisted, hatred stores. flamed high in the savage breast, and deeds of blood and cruelty so terrible as to beggar description became commonplace.

In the year 1754 the French and Indian War began in earnest. Marauding parties of Indians from the Ohio River villages made their way over war trails leading through the Ohio, Kanawha, and Big Sandy valleys. They came down from ambush on the outlying settlers at many a point in southwestern Virginia, burning the cabins, scalping the helpless women and children, and carrying the men off into captivity. The horror and the hopelessness of the times were widespread. The defeat of the crown and colonial forces under General Braddock at the hands of the combined French and Indians in 1755, left the western portions of Pennsylvania, Maryland, and Virginia without any protection from the bloodthirsty savages. The contemporaneous correspondence of Col. Washington, who as a colonial officer was an eye witness to the fateful rout of Braddock, reflects with what degree of alarm farsighted Englishmen of that time viewed the prospect in the "back country."

# THE DRAPER MASSACRE

The massacre in 1755 at Draper's meadows, now Montgomery County, Virginia, in which Mrs. Mary Ingles, her two little boys, and her sister, Mrs. Draper, were taken prisoners by the Shawnee Indians is typical of the times. The captives were taken to the Indian village at the mouth of the Scioto River, where they were subjected to great cruelties, including the

running of the gauntlet. Later Mrs. Ingles escaped while engaged in making salt at Big Bone Lick. Threading her way eastward along the south shore of the Ohio with an elderly Dutch woman who had been a prisoner for a long time, she finally came to the Big Sandy Valley. They were undoubtedly the first white women to penetrate this region.

The river was in flood, and the two women were required to ascend until a crossing could be made on drift wood. The small amount of Indian corn they had carried with them was soon exhausted, and for more than a month they lived on such wild berries and roots as they could find. Early winter with snow came. At last, faint and exhausted from hunger and exposure, and in a most desperate plight, they made their way to a cabin of friends on the. upper Kanawha. Mr. William Ingles, her husband, started out at once with a searching party, but one of his boys died before he could be reached, and the other was not found and returned until fifteen years after the massacre.1

# THE SANDY CREEK VOYAGE

It was the repetition of such bloody affairs as that which was visited on the Ingles family

that finally caused Governor Dinwiddie of Virginia to send out the "Sandy Creek Voyage" on February 18, 1756, under the leadership of Colonel (then Major) Andrew Lewis. Colonel George Washington, then the commander of all the Virginia military forces named Major Lewis to head the expedition. The command was made up principally of about 400 backwoodsmen and a few Cherokee and Chickasaw Indians who had been induced to become allies of the English settlers. Captain William Preston was placed in charge of the vanguard, and the march began from Camp Frederick in what is now Pulaski County, Virginia. Although the men were well acquainted with the Indian style of fighting, Washington appreciated better than Governor Dinwiddie the naturally severe handicaps the colony forces would have to meet, and steadfastly opposed the plan.

The purpose of the expedition was to march down the Big Sandy to the Ohio River, and thence to the several Shawnee villages which were to be destroyed. The expedition started in good spirits, but the limited food supply and the heavy rains of the season disheartened and disorganized the men. After crossing the Holston and the Clinch rivers they passed


over the divide of the Tug Fork and started down the Big Sandy Valley. On March 2nd, when about sixty miles of the journey had been traversed, Major Lewis and his command came in contact with the Indians. The wilv savages did not engage the expedition in a large encounter, but drew them on, allowing growing hunger and fatigue to weaken the Lewis com-On the 13th of March at a point mand. somewhere near the mouth of Rockcastle Creek on the Tug Fork, the men refused to proceed any further. The entreaties of Colonel Lewis were in vain. The volunteers started the disorganized return, and the conditions were so bad that Captain William Preston wrote in his Journal, "That any man in camp would have ventured his life for a supper."

Retreating upstream, provisions became completely exhausted, and the men were actually starving. The weather was extremely cold, and a heavy snow fell during the march. They stopped at the Burning Spring, a natural gas seepage, near Warfield, and taking strips of the hides of buffalo they had left there, broiled them for food. The cutting of these strips or thugs gave the Tug River its name. On leaving this point the men scattered through the mountains, attempting to reach the settlements by some short cut. In such a predicament, many of them perished, either freezing or starving to death, or killed by their savage enemies.

The failure of the Sandy Creek expedition was not only a sad blow to the settlements along the New River, but soon proved a great warring incentive to the Shawnees and other hostile tribes of the Ohio Valley. They continued their savage attacks on the border settlements, and extended their scalping and pillaging excursions into the villages of the Holston and Potomac. In these engagements they were generously encouraged and supported by the French, who were at that time at war with Great Britain. The French provided them with arms, ammunition, and other supplies, and paid a liberal bounty for English scalps. The awful carnage wrought by the savages continued until the autumn of 1765, when two treaties were made with the Indians, one at Niagara, and one at Muskingum, thus closing the French and Indian War. Through the Muskingum treaty, which was negotiated by Colonel Bouquet with the Delawares and Shawnees, two hundred and eighty-four prisoners, ninety from Virginia and one hundred and sixteen from Pennsylvania, were returned to their homes.<sup>2</sup> During this period the Big Sandy Valley had been used to great advantage by the red man as a warring basis for his depredations, and few white men with the exception of John Swift and his men, dared to enter it. Painted warriors infested every river trail and pass. Records of the times were few and poorly kept, but they are sufficient to show the troublous nature of the times and region. In 1764 marauding Indians suddenly came out of the Big Sandy Valley and devastated outlying settlements over a widespread area of southwestern Virginia.<sup>3</sup> Again in 1774 numerous scalping parties used the Big Sandy Valley as a warpath to penetrate into that region.<sup>4</sup>

# LORD DUNMORE'S WAR

The culmination of these incessant Indian hostilities, and the great carnage and terror which they spread through the country, resulted in Lord Dunmore's decision to bring about a decisive engagement and a lasting peace with the Indians. In carrying out this expedition the backwoods militia of southwestern Virginia played a leading part. The battle took place at Point Pleasant, the juncture of the Kanawha and Ohio rivers, and under the direction of Colonel Lewis and Lord Dunmore was thoroughly decisive. The engagement started



Above the placid waters of a little artificial lake on the head of Elkhorn Creek one may see this famous ''wind gap'' in Pine Mountain. It was a pass well known to the buffalo, the Indian, and pioneer.

THE UNUD GAP''



Monday, October 10, 1774. During the early part of the battle it appeared as though the Indians would gain the upper hand, but a skillful flanking movement executed by a young lieutenant, Isaac Shelby, who was to be a few years later the first Governor of Kentucky, defeated the savages and put them to rout. So quickly effected was the Indian retreat, that many of the white officers could not believe they had really withdrawn. But the warriors were disheartened and quite ready to quit fighting. The crafty chief Cornstalk saw the uselessness of the Indian's attempt to keep the white settler out of the Ohio Valley. His proposals bore fruit. The Indian forces, composed chiefly of the Shawnee and their allied tribes, were demoralized, and a lasting treaty was concluded by Lord Dunmore.<sup>5</sup>

# REVOLUTIONARY WAR REPRISALS

The decisive defeat of the Indians at Point Pleasant and their consequent humiliation had hardly begun to be felt, however, when the Revolutionary War began in 1776. During the five years which followed, the British became the chief supporters of the relentless savages, and from their posts in the Ohio Valley sent many a marauding party into southwestern Virginia. The Big Sandy Valley continued to prove a convenient field base for the savages, and as late as March, 1781, scalping parties came across the Big Sandy trail to burn and pillage in the Holston River settlements. Captives were taken, and the new country was thrown into great confusion.<sup>6</sup> Though a treaty of peace was negotiated by Colonels Campbell, Martin, Shelby, and Sevier, British agents continued to urge the Indians in their depredations. The records of the Clinch Valley tell of numerous massacres of settlers and white hunters on the headwaters of Sandy and in the Clinch River valleys even to September, 1784.

Though organized invasions of central Kentucky ceased about 1783, small predatory bands of Indians made the outlying settler's life unsafe for still another decade in every part of the new territory.<sup>7</sup> Daring English hunters penetrating into the headwaters of the Big Sandy in the autumn of 1785 saw everywhere signs of warring and scalping parties of Indians, who still made their bloody forays into the Clinch River Valley through this convenient pass.<sup>8</sup>

# INDIAN OUTRAGES AND DEFEAT

In 1787 Jennie Wiley, wife of an outlying settler, Thomas Wiley, in Abb's Valley, was captured by a mixed band of Cherokees and Shawnees. While her family was being massacred, she was dragged away, her captors leading her into the Big Sandy Valley and almost to the mouth of the Scioto on the Ohio before they turned back to a temporary encampment near the mouth of Mud Lick Creek in Johnson County. From this camp, after many hardships and privations, she escaped in the night to the recently erected Harman's Station. just below the mouth of Johns Creek in the Levisa River bottom land.<sup>9</sup> From this point Mrs. Wiley made her way back in safety to her husband; and years later both returned to the Big Sandy, where they took up their residence and started life anew near the mouth of Toms Creek in what is now Johnson County.

About the time of the Wiley massacre the depredations of the Indians became so widespread and terrible that the settlers occupying Harman Station were forced to flee back to the older settlements. The violence of the Indians did not cease, and as soon as Harman's Station was abandoned, it was

burned to the ground. In 1790 the blockhouse which Charles Vancouver, a Londoner. and his party had erected during February and March, 1779, on the point between the Tug and Levisa Forks of the Big Sandy, had to be abandoned. Again, the whites had no sooner left than the Indians came down upon it and burned it, leaving but a pile of smouldering ashes to mark its location.<sup>10</sup> Finally General Anthony Wayne's victory at Fallen Timbers. near Toledo, August 3, 1795, was followed with a treaty of peace with the Northwest Indians made at Greenville, Ohio, August 20, which relieved Kentucky from any further defensive and offensive warfare against the red men.<sup>11</sup> The Big Sandy Valley, the last warring stronghold in eastern Kentucky, was thus thrown open to settlement.

# THE SPANISH INTRIGUES

While the increasing hostility of the Indian tribes was the great problem of the "back country" during the latter part of the eighteenth century, stirring events were taking place at home and abroad which directly involved eastern Kentucky. Along the Atlantic seaboard the Revolutionary War was dragging on to its wearisome end. Washington was playing for

Cornwallis at Yorktown. The Continental Congress had ceased to exist, except in name. Dr. Benjamin Franklin was in Paris urging a larger assistance from France. National recognition by Spain was regarded as necessary to the solution of the problems of the infant United States. It was held that Spanish approval would bring about a like attitude on the part of France and other European nations, thus ending the war.

During the years 1779-1780 John Jay was sent as minister plenipotentiary to the Court at Madrid to arrange this difficult matter. Spain, fully aware of the strength of her position, made a bold play for the entire Mississippi Valley. At this point, had it not been for the patience and high patriotism of John Jay, it is very probable that during the period of its early settlement at least, the Big Sandy Valley would have become a part of the Spanish frontier. It would have been backed by a vast Crown territory extending from the proposed Appalachian boundary of the new American Republic to the extreme southwest. The intrigues of the allies, France and Spain, during the latter part of the American Revolution led Don Diego de Gardoqui, the Spanish charge d'affaires, to contend "that the territory of the United States should extend no farther west than the settlements permitted by the proclamation of (the English King George of October 7th) 1763; that the United States thus having no territory upon the Mississippi, had no right to navigate that stream ....."<sup>12</sup>

Though news traveled slowly in those days, it was not long before the settlers in Kentucky and Tennessee learned that the pressure of the seven northern States for a commercial and political treaty with Spain had forced Jay unwillingly to propose that the United States waive its navigation rights to the Mississippi for a period of twenty-five years. Prompt and forceful action on the part of the western frontiersmen was impossible, but their violent resentment soon found its way to the East. In this time of crisis Jay decided that a treaty which lacked the support of the people most affected would be worse than none at all. He. therefore, immediately withdrew all of his proposals to Madrid and leaving that country joined John Adams at Paris. Jav did not know it then, but Spain was simply using the "Mississippi Navigation Proposals" to alienate the people of Kentucky and Tennessee from the new union of thirteen original States. His

sagacity it now appears was quite the equal of the secret diplomacy of the old world courts.

It had been the plan of Vergennes, the French Secretary of State, to give Spain everything south of 31° N. Lat. and west of the Alleghenys, or at the farthest, the Ohio River. Counts Luzerne and Aranda maintained a united insistence upon these boundary terms in the proposed treaty. Both Jay and John Adams were resolute in their opposition, though the Congress was half inclined to allow the concession. Finally by exercising an adroitness of diplomacy seldom equaled, these courageous gentlemen, joined at last by Dr. Benjamin Franklin, concluded on November 30, 1782, secret provisional articles to a treaty between Great Britain and the United States.

This treaty, which was signed September 3, 1783, nearly a year later, eliminated the restrictions of the proclamation of 1763—the Allegheny frontier—so much sought by France and Spain. By it the western boundary of Virginia was established, as far as the British were concerned, at the Mississippi River, and the Big Sandy Valley and all of Kentucky was by the terms kept open for American settlement. But the region was not freed from the prospect of Spanish provincial control. Though the East little suspected the course of changing events in the frontier country, the sleek and artful hands of General James Wilkinson and Judge Benjamin Sebastian soon made the stage ready for the last act of this absorbing international drama in Kentucky.

The acknowledgment by England of the boundary on the west, desirable as it was, did not bring security to the settlers. Murderous Indian forays from the north continued, and though Patrick Henry, Governor of Virginia, in 1786 sought aid from Congress, the Kentuckians were finally forced to organize under the leadership of George Rogers Clark an armed resistance to the savage. The apparent lack of interest indicated by the constituted authorities of the new republic in the vital affairs of the western country, coupled with the scheming machinations of certain political adventurers, who continued to ably delineate the advantage to the Bluegrass planter of a closer union with the Spanish interests to the South. resulted in a growing feeling of unrest and dissatisfaction.

When in 1788, the Seventh Convention of Kentucky assembled at Danville, it was addressed by the disloyal General Wilkinson, a hireling of the Spanish Court. Shrewd politician that he was, he scrupled not to put Kentucky on trial as to whether it would remain an unprotected western outpost of the new United States or voluntarily detach itself from Virginia and cast its lot with the Spanish provinces to the south. The open navigation of the Mississippi River, so greatly desired by the planters of the Bluegrass as an outlet for their tobacco and other products, was offered by the Spanish Governor Miro as a first reward for the latter move.

For a day or two the political fate of Kentucky stood in the balance, while a pictured rainbow of agricultural prosperity matched its weight against that of a new patriotism. Sectional feeling ran high, involving many of the leaders of the embryo State. At length while some delegates openly favored the treasonous scheme of Wilkinson and his associates, the majority of the convention, loyal pioneers of Kentucky County, stood proudly for their place in the new American Union of States and against any illegal separation from Virginia. Good fortune had again smiled upon the rich though solitary forested hills of the Big Sandy Valley, saving it once more and for all time from the clutches of Spain. As the historic convention at Danville disbanded, adventurers,

surveyors, and explorers just returned from the field were filing in tidewater Virginia the first surveys of the upper part of the Big Sandy Valley, while at each of the rock-ribbed passes at the head of the great river stood the finest Anglo-Saxon blood America has ever known, ready to claim the land and hold it by homestead.

#### NOTES TO CHAPTER III

<sup>1</sup> Tours, Croghan, in Early Western Travels. Thwaites, Vol. I, p. 134; and Travels, Nuttall, in Vol. XIII, p. 59. Also History of Kentucky. Smith, pp. 27-28. Also Sketches of Virginia, 2nd Series (footnote), pp. 150-159. Also Trans-Allegheny Pioneers. Hale, p. 29. Also Documentary History of Dunmore's War. Thwaites & Kellogg, p. 101. Also History of Kentucky. Collins, Vol. II, p. 53.

<sup>2</sup> History of Southwest Virginia. Summer's, p. 82.

<sup>3</sup> History of Southwest Virginia. Summer's, p. 81.

<sup>4</sup> Documentary History of Dunmore's War. Thwaites and Kellogg, p. 204. Also History of Tazewell County and Southwest Virginia. Pendleton, pp. 281, 295.

<sup>5</sup> Tour, Cuming, in Early Western Travels. Thwaites, Vol. IV, p. 142. Also Documentary History of Dunmore's War. Thwaites-Kellogg, pp. 9 to 28. Also History of Tazewell County and Southwest Virginia. Pendleton, p. 290.

<sup>6</sup> History of Southwest Virginia. Summer's, p. 349.

<sup>7</sup>Kentucky a Part of Virginia, Duke, in The South in the Building of the Nation, Vol. I, p. 263.

<sup>8</sup> History of Southwest Virginia. Summer's, p. 387.

<sup>9</sup> The Big Sandy Valley. Ely, pp. 450-451. Also Founding of Harman's Station. Connelley, pp. 26-92.

<sup>10</sup> Big Sandy Valley. Ely, pp. 11-12.

<sup>11</sup> Kentucky a Part of Virginia, Duke, in The South in the Building of the Nation, Vol. I, p. 263.

<sup>12</sup> The Spanish Conspiracy. T. M. Green, p. 19.

# CHAPTER IV

# LOG CABIN STRUGGLE


### (1772-1820)

The great tide of immigration which flooded central and western Kentucky during the last quarter of the eighteenth century with homesteaders, spent itself in finding out the more remote areas in the mountain regions where good bottom land was available. As early as 1772 the rich river lands of the lower Big Sandy had become known in the eastern part of the Old Dominion. John Swift and his associates, for all the secrecy that attended their adventures, must have said much concerning Kentucky in the course of time. Col. Washington, who was personally interested in lower Big Sandy Valley land ventures, undoubtedly aided the spread of the news through the East, while others of whom we have no record presumably returned to praise the wilderness land of the Louisa. The earliest petition for a large land grant in the Big Sandy is that of Carter Braxton, Richard Corbin, Samuel Thompson, John Blair, Thomas Walker Gilmer and others who sought the Honorable John,

Earl of Dunmore, Royal Governor of Virginia, April 25, 1772, for 59,000 acres of land, beginning at the mouth of the Louisa River and extending along the Big Sandy to the Ohio.<sup>1</sup>

While the interest of the land speculators centered in the lower Big Sandy Valley, the homesteaders were beginning to look with covetous eyes at the rich river and creek bottom lands farther up the Valley. In 1773 Enoch Smith, Richard Spur, John Wilkerson, and William -----, pioneering on the headwaters of Johns Creek, in what is now Pike County, built a horse pen of logs. It stood for many years. This rude shelter was located about five miles east of Pikeville, and has been used as a starting point in many of the old land surveys<sup>2</sup> of that vicinity. Whether they at this time built a cabin nearby and occupied their land is not revealed, but it seems doubtful, because of the hostility of the Indians then in this region.

A year later, April 29, 1774, John Floyd, who was soon to give his name to all of Eastern Kentucky, dropped down the Ohio and passed the mouth of the Big Sandy. As assistant surveyor, under Colonel William Preston of Fincastle County, he was bent on surveying new lands for Patrick Henry and others.



During the early days hand-made wool and cotton bed coverings such as these were made and used in nearly every Big Sandy household. These patterns from left to right are: (1) Sea Star, red and white; (2) Shail Trail and Cat Tracks, blue and white; (3) Doors and Windows, red and white; (4) Rattlesnake Trail, blue and white.



Digitized by Google

.

Colonel Floyd, who later became widely known during the celebrated Indian campaigns in central Kentucky, Indiana, and Illinois, was accompanied by a Mr. Douglas, a Kentucky explorer of experience, and by Hite Dandridge, Thomas Hanson, James Knox, Roderick McCra, and Mordecai Batson. Thomas Hanson kept a journal<sup>3</sup> of the expedition which throws much light on the hazardous nature of the enterprise. Colonel Floyd was well advised of the hostile activity of the Shawnees in eastern Kentucky and the Ohio bottoms, and for this reason evidently made no attempt to survey lands in the Big Sandy. His surveys were confined principally to the areas along the Ohio below the Shawnee camp at the mouth of the Scioto. In the fall of this year, after many adventures, Floyd returned to the East, where he joined the Colonial forces assembled at Point Pleasant and assisted materially in the defeat of the Indians in the Lord Dunmore campaign.

Although the Big Sandy Valley was much overrun at this time by small bands of vicious Indians, it was occasionally used of necessity by the leaders of the border militia. On June 12, 1775, Captain William Russell, stationed at Point Pleasant at the mouth of the Kanawha, dispatched a letter to Colonel William Fleming, in which, among other things, he said: "I am this morning preparing to start off our cattle up Sandy, and expect that the Command will leave this Wednesday or Thursday at farthest, and shall decamp myself with a convoy to the other Stores next Monday, and expect to overtake the stock at the Big Painted Lick (near Paintsville) about sixty miles up Sandy."<sup>4</sup>

# THE FIRST SETTLERS

Tradition has it that among the very earliest settlers of the upper Big Sandy were "Dad" Owen, "General" Ratliff, James Honaker, and Kinsey B. Cecil, all of whom settled along the Big Sandy, near the site of Pikeville, between 1785 and 1790. In the early fall of 1787 Matthias Harman, one of the traditional "Long Hunters of Kentucky," accompanied by a party consisting of Henry Harman, Henry Skaggs, James Skaggs, Robert Hawes, some of the Damrons and a man named Draper, in all about twenty men, constructed a rude log hunting-camp in a "rock-house" on the head-The camp unwaters of the Big Sandy. fortunately was located on an Indian trail, resulting shortly thereafter in bringing Harman and his men into an engagement with a mongrel band of warring Shawnee, Chero-

Digitized by Google

kee, and Delaware Indians. Some of the Indians were slain, and as a reprisal the savage leaders moved swiftly over the headwaters of Big Sandy, as was their common custom. There they fell upon the outlying Virginian settlements and perpetrated the Wiley massacre.<sup>5</sup>

Harman and his companions, sensing that the Indians would seek this kind of revenge, returned home immediately, but too late to prevent the terrible atrocity. They soon organized a party and followed the savages and their captives, Mrs. Wiley and her baby, into the Big Sandy Valley. Harman intended to overtake them if possible, and if not, to establish an outpost station in the Big Sandy which would discourage further depredations by the marauding Shawnees and their allies in the Clinch and Holston river settlements. After following the trail of the Indians several days, Harman and his companions lost it in the flood waters of the Levisa Fork.

# HARMAN'S STATION ESTABLISHED

Then prospecting the country carefully, they finally selected a site in the Big Sandy bottoms just below the mouth of Johns Creek, and erected, in the fall and winter of 1787 and 1788, a log fort, which became known as Harman's Station. This was the first English outpost in the Big Sandy Valley of which there is a definite record.<sup>6</sup> It was to this block house that Jennie Wiley fled after her escape from the Indians on Mud Lick Creek. Had it not been erected, it is altogether likely that Mrs. Wiley would never have made good her escape from the savages, or lived to tell the terrible tale of her captivity. In the winter of 1789 Indian reprisals were continuously directed against this outlying English block house, and the Harmans were forced to abandon it.

The Shawnees looked with great disfavor upon the attempts of the Harmans, and the subsequent attempts of Vancouver and his party, to establish themselves on the Big Sandy. Not only were these settlements spoiling one of the last large hunting-grounds of the Indians, but they were barring the only through and direct route available to the Shawnees leading to the growing settlements on the Holston and Clinch rivers to the southeast. With the warring trails up the Big Sandy Valley permanently closed to them. the sagacious Indian chiefs saw that in the near future their reprisals upon the rich English settlements would end. The settlers also saw the certain

advantages of acquiring the Big Sandy Valley, and in the year 1790, Harman's Station at the mouth of Johns Creek was rebuilt, never again to be given up to the Indians.

# LOCATION OF PRESTON'S STATION

In 1791 John Spurlock erected the first permanent house where Prestonsburg now stands. The temporary camps of John Graham and other Virginia surveyors had preceded him, but to him belongs the credit of being the first to build his home in this locality. Spurlock's settlement being the earliest in point of time, gives Prestonsburg the distinction of being the oldest town on the Big Sandy River. The original cabin built by John Spurlock, the pioneer, stood for many years as a landmark in the "back-from-the-river" part of Prestonsburg, near the present residence of Mr. J. M. Davidson. Closely following Spurlock came a number of other families, and within a year or so the place became known as Preston's Station. It was so called in honor of John Preston of Augusta County, Virginia. He had been a member of the Virginia Legislature and was for many years the Treasurer of the Old Dominion. He came from a notable line of Londonderry-Irish ancestry, his father having been Col.

۰.

William Preston of border warfare fame. His grandfather, John Preston, the emigrant, a man of means and culture, came to America from Ireland in 1740 and settled in Augusta County, Virginia.<sup>7</sup>

John Preston in company with John Graham was interested in several large grants in this vicinity. One of these, known later as the Osborn tract, situated in the bottoms of Middle Creek near the Sandy River, was surveyed for Preston by John Graham December 24, 1787. Graham himself owned in fee a large portion of the land on which Prestonsburg is now located, and on June 26, 1815, he sold all the ground for the streets and alleys and the courthouse square of this town to the county of Flovd for the nominal consideration of one dollar There is little evidence that John Preston cared much for this wilderness country which so early in its history honored him. He made Harry Stratton his agent in the Big Sandy Valley, and subsequently transferred all of his principal surveys to John Graham.

In the year 1799 Preston's Station became known as Prestonsburg, and was made the county seat of the newly created Floyd County, which then comprised all the eastern portion of the State. John Graham, who had been the

Deputy Surveyor of Mason County, Kentucky, when this Ohio River county included the entire Sandy Valley, produced the first map of Prestonsburg in 1797, prior to the erection of Flovd County. After the organization of the new county this map was filed in the records of the county clerk, where it was destroyed by fire in 1808 when the first Flovd County Court House burned. In 1810 a duplicate of the original plat of the town of Prestonsburg was made a part of the Floyd County records by order of the Floyd Court. This court was apparently both a circuit and county court (App. D) during these early times. John Graham and Alexander Lackey were the judges.


# THE PIONEER LEADER

John Graham, who was born in Augusta County, Virginia, January 1, 1765, was the one real leader in the Valley during the period of its early settlement. He had seen service in the Eighth Virginia Regiment on the Continental line during the Revolution, and with Virginia Treasury warrants had made large purchases of lands in the Big Sandy. Of a versatile temperament he was, at various times, soldier, explorer, surveyor, landowner, merchant, banker, judge and representative from

Mason County at Frankfort. Such varied activities, characteristically early American, were quite as much a product of the times as the man. Yet it must be said in all fairness that John Graham, like other Kentucky pioneers of exceptional ability, recognized and took advantage of his civic responsibilities and regional opportunities as they presented themselves. Therein lay the secret of the personal success which made him in his latter years not only a very wealthy and highly respected gentleman, but the largest individual land owner of eastern Kentucky. Educated in the Old Dominion, he possessed withal an attractive and cultured personality, which, coupled with a wide reputation for personal fearlessness and achievement, made him decidedly the outstanding figure of his time in the Big Sandy Valley. Though a hundred years have now passed and no direct descendant lives to perpetuate the line of this illustrious pioneer, tradition colorful and quaint in the "Sandy Country" still honors the name of John Graham.

# THE GREAT INVASION

About 1792, Vancouver's Station, which had been destroyed by the Indians in 1790, was re-established on the tongue of land between



# AN OLD TIME VIEW OF PRESTONSBURG

Although the first county seat town on the Big Sandy River, Prestonsburg had but two or three streets and twenty or thirty buildings, including the court house and lail, in 1850. This yew, characteristic of the 'old town'' during the period of this history, is from the west side of ''Sandy'' looking north down Second Street. It was taken by R. O. B. Thruston in 1887.

Digitized by Google

Digitized by Google

the Levisa and Tug forks of the Big Sandy.<sup>8</sup> A few years later this settlement was known as "Balchlutha," and is so designated on the early maps of the State.<sup>9</sup>

In 1789 the Leslies attempted to make a settlement at the mouth of Paint Creek on the Tug River, but were driven out by the vigilance of the Indians. They returned, however, in 1791; but instead of locating on Pond Creek, they crossed over on to Johns Creek, and formed what was later known as the Leslie Settlement. About this time came the Damrons, Harmans, Auxiers, Grahams, Browns, Marcums, Johns, Hammonds, Weddingtons, Morgans, Harrises, Pinsons, Walkers, Williamsons, Marrs, Mayos, Lackeys, Laynes, Prestons, Boarders and many others.<sup>10</sup> In 1793 the Big Sandy and adjacent regions of eastern Kentucky, while legally a part of Mason County, Kentucky, had already become known as District No. 1, Floyd County. The rapidity with which this section was being settled can be inferred from the fact that during the three years which had elapsed since the re-establishment of Harman Station in 1790 at least four hundred and thirty families and four hundred and forty-eight male whites above the age of twenty-one chargeable with tax were resident settlers in this section.

The following men were residents of Floyd County—essentially the Big Sandy region in 1793.<sup>11</sup> Assuming three or four to a family, there were therefore not more than about 1,500 souls in the entire Valley at that time:

Abbot, Joseph Adamson, Andrew Adamson, John Aikins. Gabriel Aikins, Richard Allen. Barnibas Allen, Joseph Bagby, Robert Baker. Joshua Baker, William Baley, Grombright Baley, Henry Barackman, Jacob Barkley, James Barr. Margit Bartle, John Bayles. Daniel Beale, John Bellvil. Samuel Belt. John Bennitt, Elisha Bennum, Robert Berry. Elijah Berry, Henry Berry, William Black, James Black, John Blanchard, John Blasher, Henry Blasingam, James Boyd, John

A

Allen, Natha Allison, John Aplegate, Richard Archer, Benjamin Armstrong, John Ayers, Richard

В

Boyd, Thomas Boyd. Thomas. Jr. Boyd, William Brannan, Alex Brannan, David Braughtem, Benjamin Briant, Presley Brinson, Thomas Brosheres, Thomas Brown. Grier Brown, John Brown, Joseph Brown, Robert Brown, Vincent Brown, William Browning, Basil Bruner, John Buchanan, William Buckanan. Alex Buckingham, Enoch Buckler, Stephen Burous. Waters Byland, Samuel

Callan, William Calvin. James Calvin. Luther Calvin, Stephen **Campbell**, Francis Campbell, John Campbell, Johnston Camron. Daniel Cane, Dennis Carbry, John Carpenter. Richard Carter, James Cartmall, Samuel Case. Goldsmith Chambers, William Chinworth, Abraham Chinworth. Arthur Chinworth, Elijah Chinworth, John Chinworth, Thomas Clemon. John Clemons, Joseph

Daley. Charles Daugherty, Nancy Davison, Josiah Davis. James Davis, Robert Davis. Samuel Davis. Thomas Davison, Andrew Davison, Josiah Davisson, John Davos, John Deshai, John Devore, Jeremiah Devore, Nikolas Dill, Solomon Disher, Christopher С

Clerk, James Clerk. William Combs. Joseph Conrey, John Conrey, Jonathan Coopper. Vincent Cook. Catherine Courent, William Courne, John Covert. John Cox. Jacob Crabb, Faney Craig. Heathey Craig, Servis Crane, Elihu Crosey. Moses Crosley. William Crute, John Cuppy, Henry Curtis. George Curtis, James Curtis, John

D

Dixon, William Doniphen, Anderson Doniphen, Joseph Donivan, Ephream Donivan, Joseph Dowden, John Downing, Ellis Downing, John Downing, Robert Downing, Timothy Downing, Timothy Downing, Timothy, Jr. Drake, Philip Duvall, P. John Dye, John Dye, Stephen Eaglebrier, Martin Eales, John Earl, David

Feagins, Daniel

Fee. John

Fee, Thomas

Fee. William

Ferree, John

Fields. Suth. Fink, Daniel

Gale. John

Fields, Simon

Fisher, George

Galoway, John

Gash. Thomas

Gaskins. John

Gates. William

Gill, Edward

Goble, Calib

Gardner, Abraham

Fitzgerald. Benjamine

Feagins, Fielding

Fee. Thomas. Jr.

Е

F

Edwards, James, Jr. Ellis, John Fitzgerald, William Forbes, William Foster, Nathaniel Fowler, Edward Fowler, Edward, Jr. Fowler, James Frakes, Robert

Edwards, James

Frakes. William Frasure, Benjamine Furmon, Thomas Furr. Edwin

G

н

Goble. Daniel Goforth, William Goodey, William Gormon, William Gragson, Richard Green, Leonard Gunsaulas, Daniel Gunsaulas, James

Helms, Meridith Helms, William Henderson. Andrew Henry, John Hester, Martin Hook. John Hough, John Howel, Abner Hughey, Alexander Hughey. Charles Hughey, Jane Hughey, John Hunter, Patrick

Gennings, William

Hambletun, Alexander Hansaker. Jacob Hardin, John Hardister, Uriah Harison, John Harper, William Hary, Charles Hatfield, Adam Hathaway. Silas Hathaway, William Haynes, Thomas Headley, George Heazelton, Daniel Hellmun, Joseph

88

I

J

#### Irland, Hance

Irland, James

Jackman, Edward Jackson, Mary Johns, John Johnston, John Johnston, Thomas Johnston, William

Kelley, Joseph Kelly, John Kelly, Nathan Kelsey, James Kelsey, Thomas Kelsey, Thomas, Jr.

Lake, Asa Lakin, Benjamine Lakin, Joseph Lakin, Samuel Laney, John Legate, Alexander Leitch, David Leonard, Jese Leonard, Valentine Levingston, David Lewis, John

12

Machis, John Mains, George Markland, Jonathan Marsh, William Marshall, James Marshall, Richard Marshall, Thomas, Jr. Jolley, Alexander

Jones, Jacob Jones, Michael Jones, William Judd, Daniel Jurdin, Samuel

### ĸ

Kenton, John Kenton, Simon Kiger, George Kiger, John Kilgore, Samuel King, John

#### L

Light, Jacob Lindsey, Thomas Logan, John Logan, Samuel Logan, William Lounsdale, Thomas Love, Leonard Loyd, D. Richard Lucas, Abraham Lunt, Ezra Lyne, James

М

Marshell, Robert Masters, Richard Masterson, John McArthur, John McCan, Lanty McClure, James McCormack, James

### M-Continued

McCullock, Joseph McDonald, Joseph McDonald. Valintine McFarland, Samuel McGinness, Thomas McGunkins, William McKindley, James McKindley, Richard McKinsey, Mordica McMicheal, Margit McNight, John McNulley, Hugh Mears. David Meek, Robert Melott, Thomas Meranda, Isack Meranda, James Meranda, James, Jr.

Meranda, Samuel Merrill, Joseph Merrill, Reuben Miles, James Miller, James Miller. John Miller, John, Jr. Miller, Robert Mills, Elijah Mills, Jacob Mitcheal. Samuel Mofford, Daniel More. William Morow, James Moulton, Lerry Murphey, David Murphey, Deniss Murphy, James

Nailer, Samuel Newlin, George Newlin, Harrod

Oliver, John Osburn, Ebenezer Osburn, Morice Newman, Elias Nicholas, Thomas

0


Ν

Overfield, Abner Owins, Wm.

#### Ρ

Patten, John Peck, Daniel Peddicord, John Penner, John Perry, Samuel Pickett, William Pribles, James Price, Pugh

# Digitized by Google



Digitized by Google

.

R

Rains, John Rains, William Ralison, Richard Ramsey, Hanah Rankins, Moses Rankins, Robert Rardin, Ann Rardon. Timothy Ratleif, William Records. Laban Recter. Frederick Reddick, Thomas Redick, Joseph Redin, Reubin Redmun, Daniel Redmun. Gabriel Reed, Jacob Reed. John Reed. William Rees. Thomas Reval. Adam Reves. Austin

Sallars, Elizabeth Scott. John Scott, John Sellers. John Sellers, Leonard Sergent, Thomas Shannon, Jeremiah Shaw, James Shawhan, Derbey Slow, Thomas Smith, Alexander Smith, Andrew Smith, David Smith, Jese Smith. Samuel Smith, William Smock, Mathew South, William

Reves. Benjamine Revnolds. Jonah Riccords, Josiah Riccords. Spencer Richards, Daniel Riddle. Isack Riffle, Jacob Right, Robert Ringland, James Riordin, John Rippy, Henrey Ritchey, David Ritchey, William Robison, William Rogers, Henrey Rose, Enoch Rose, Jonathan Ross, Jonathan Ross. Richard Rubart, John Ruth. Davis Ryan, Micheal

S

Spencer, John Spencer. William Sroufe, Adam Sroufe, Boston Steers, Hugh Stephenson, John Stephenson, Joseph Stephenson, Nathan Stephenson, Richard Stephenson, Thomas Stephenson, William Stillwill, Joseph Stoutt, Hosea Stoutt. Job Stuart, William Sutters, George Swan, Hugh

91

т

Tatman. James Tatman, Joseph Taylor, Henry Taylor, James, Jr. Taylor, James, Sr. Taylor, John, Jr. Taylor. John. Sr. Taylor. Robert Taylor, Simon Teel, William Tenniss. Samuel Tharp, Andrew Thomas, Absalum Thomas, Philomon Vansickle, William Walker, David Walker, Obedian Walker, William Ward, Charles Washburn, Cornelious Washburn, Jeremiah Washburn, Joseph Waters, Josephus Watson, Robert Waugh, John Weathringtun, John Weathringtun, Joseph Weathringtun, William Welch, Anthoney Welch, Christopher Wells, Nathan Wells, Robert West, James West, John Westbrook, Richard Whaley, John White, David

York, Charles Young, John Thomas, William Thompson, Bennerd Thompson, Mary Thompson, Mathew Thompson, Price Tigart, Arthur Tingley, Levi Tout, Abraham Travis, Nickodemus Treacle, Stephen Trushell, Solomon Tuel, Barton Turner, James

.....

v

w

Vaughan, Daniel

White. Francis White, Levy White, Stephen White, Thomas Wiley. Elisha Wiley, John Wiley, Robert Wiley, Water Williams. Thomas Wills, James Winn, John Woocutt, John Wood, Amey Wood, Benjamine Wood, Christopher Wood, George Wood, William Woodard, William Woods, Jeremiah Woods, Thomas Woods, Tobias Wright, Joseph

Y

Youngman, Jacob Youngman, Jacob, Jr.

## THE LOWER SETTLEMENTS

While the settlements of the upper Big Sandy progressed through migrations from the New, the Clinch and Holston valleys, the continued hostility of the Shawnees in the Ohio Valley made it impossible for the settlers to gain a foothold in the lower part of the Big Sandy. In 1793, travelers passing down the Ohio to central Kentucky found no inhabitants at the mouth of the Big Sandy.<sup>12</sup> The town sites of Catlettsburg and Ashland were then a primeval wilderness, and gave no indication of the large settlement that was taking place in the upper part of the Big Sandy Valley. As late as 1796 and 1797 the banks of the Ohio from Pittsburgh to Maysville were almost uninhabited. It is said that at this time there were scarcely thirty families scattered along this great stretch of over 400 miles of inland waterway. Following conclusions of peace with the Indians in 1795, however, emigration became rapid, and by 1802 log cabins of the settlers were dotted all along the banks of the Ohio, and were frequently in sight of each other.<sup>13</sup>

Finally, though not until about 1807, the strategic position of Catlettsburg—at the mouth

of the Big Sandy—was seen. About that time two large houses, one of logs and the other clapboarded with a sign post before the door, stood at this point, and marked the future location of the city. One good brick house also stood at the mouth of Keys Creek on the Ohio. now known as Normal. A little farther on a gentleman by the name of A. M. Colvin had an excellent frame house on the Kentucky shore opposite Hanging Rock. This was near the site of Ashland.<sup>14</sup> Judge Jesse Bryan Boone son of Daniel Boone, the pioneer, who lived here<sup>15</sup> with his son for a time following the establishment of the county in 1804-was then justice of the peace in Greenup County, Kentucky, and undoubtedly exercised some authority well up into the Big Sandy Valley, because of the remoteness of Prestonsburg, the seat of Flovd County.

Though the first quarter of the nineteenth century witnessed the settling of the lower Big Sandy Valley with great rapidity, a large portion of the people who came in were nothing more than squatters who occupied without question land which had been surveyed and was owned by others. Early travelers going by boat down the Ohio River frequently spent the night at the settlement at the mouth of the Big Sandy, and thus became acquainted with the existing conditions. Thomas Nuttall, a cultured gentleman of Philadelphia, who in his overland journey to the great southwest spent the night of November 7, 1818, with some settlers near the mouth of the Big Sandy, wrote as follows in his Journal<sup>16</sup> concerning his impression of the people and the region:

"Near to this line (Eastern boundary of Kentucky) commences the first appearance of the cane (Arundinaria macrosperma), which seems to indicate some difference in the climate and soil. The settlements are here remote, the people poor, and along the river not so characteristically hospitable as in the interior of Kentucky. Landing rather late, we took up our lodging where there happened to be a cornhusking, and were kept awake with idle merriment and riot till past midnight. Some of the party, or rather of the two national parties, got up and harangued to a judge, like so many lawyers, on some political argument, and other topics, in a boisterous and illiberal style, but without coming to blows.

"The cornfields at this season of the year, are so overrun with cuckold-burs (Xanthium strumarium), and the seeds of different species of Bidens or Spanish-needles, (30) as to prove extremely troublesome to woolen clothes, and to the domestic cattle, which are loaded with them in tormenting abundance. In consequence of these weeds, the fleece of the sheep is scarcely worth the trouble of shearing.


"The people here, living upon exigencies, and given to rambling about instead of attending to their farms, are very poor and uncomfortable in every respect; but few of them possess the land on which they live. Having spent everything in unsuccessful migration, and voluntarily exiling themselves from their connections in society, they begin to discover, when too late. that industry would have afforded that comfort and independence which they in vain seek in the solitudes of an unhealthy wilderness. We found it almost impossible to purchase any kind of provisions, even butter or bacon, nothing appearing to be cultivated scarcely but corn and a little wheat. I was again informed of the existence of aboriginal remains in the vicinity of the place where we arrived this evening."

But the abject conditions so clearly portrayed by Nuttall as existing among the people close about the mouth of Big Sandy did not extend far up the river. It must be remembered that the Ohio River was at this early time the great inland highway of immigration to the west and southwest. Down it came many classes of people, desirable and undesirable. Those with little or no substance stayed close to the main river, rarely venturing up the larger tributaries, such as the Kanawha and Big Sandy, except for very short distances. Their habitations, miserable for the most part, were generally of a temporary nature, in which they eked out an existence based on very slight and intermittent effort. It may be pointed out that even to this day the Ohio River is infested with a similar class of people who, drifting along with the current in houseboats and flatboats of every description, neither work nor worry beyond the bare necessities of life, which an indulgent society accords them as a matter of custom.

## THE IMMIGRANT TRAIL

The settlement of the upper Big Sandy was in fact an overflow from the great stream of immigration westward bound from the seaboard towns in Pennsylvania, New York, New Jersey, Maryland, and the plantations of Virginia and the Carolinas. These people were for the most part home-seekers and adventurers, rough and ready to a degree, but slightly understood to-day. Native intelligence, ability and good health made up for a general deficiency in advanced education, which indeed would have found little opportunity for practical use during this early period. Making their way up the great valley of Virginia, with the Blue Ridge to the east and the Alleghenys on the west, the most of these pioneers passed from the Shenandoah onto the headwaters of the New River, and thence to the Holston, the Clinch and the Powell rivers.

From this point the principal trail lead most of them through the Cumberland Gap into central Kentucky over the Wilderness Road. Some keeping on, however, followed down the Clinch and Holston and made their way overland into central Tennessee. while others continued to push even farther into the south-During the height of this great transwest. monstane migration from 1785 to 1810, a few annually turned northward into the New River Valley, and others left the trail for the north at Fort Chiswell. These were principally Virginians and Carolinians who were attracted by the reports of the rich bottoms in the Big Sandy Valley. They made their way over the heads of the Tug and the Levisa Forks, some coming over Pound Gap. All were prepared to



Over this "trace," each in turn, passed the buffalo, the Indian, the explorer, and the homesteader of the Big Sandy Valley.



Digitized by Google

ı

resist the hostility of the roving Shawnees and Cherokees who still infested this region. By so doing they hoped to prove their title to the desired land, and re-establish in this western wilderness the system of plantations so richly productive in the river valleys east of the mountains.

Isaac Weld, an educated young gentleman from Dublin, Ireland, in commenting later on his experience along the Wilderness Trail in Virginia during the years 1795-1797 said:<sup>17</sup>

"As I passed along the road from Fincastle to the Potowmak which is the high road from the Northern States to Kentucky. I met with great numbers of people from Kentucky and the new State of Tennessee going towards Philadelphia and Baltimore, and with many others going in a contrary direction to 'explore,' as they call it, that is to search for lands conveniently situated for new settlements in the western country. These people all travel on horseback, with pistols or swords, and a large blanket folded up under their saddle. There are now houses scattered along nearly the whole way from Fincastle to Lexington, in Kentucky. It would be still dangerous for any person to venture singly; but if five or six travel together

they are perfectly secure. Formerly travelers were always obliged to go forty or fifty in a party."

It was indeed a time and a place for stout hearts. Only the hardiest and most adventuresome of this great westward moving cavalcade dared to leave the beaten trail to attempt the possession of the choice lands on the headwaters of the Big Sandy. A naturally selective process, it early determined the fibre of the men and women who were to settle the upper part of the valley. And later this strength of character and physical prowess which had been the necessary asset of the pioneers became the heritage for one of the most notable groups of families of any part of the southern Appalachians.

## POPULATION GROWTH

The unique story of the settlement of the Big Sandy Valley, thus told chronologically by incident and tradition, is enriched somewhat by an examination of the figures of growth of the regional population. In the way of resumé it is seen that in 1790 the trans-Allegheny settlements were principally confined to central Kentucky centering about Lexington and Louisville, and to central Tennessee centering about

100

Nashville. There was also a small settlement on the Ohio near the mouth of the Kanawha River. The Big Sandy Valley lying between was virtually an unpeopled wilderness still traversed by vicious Indian bands and an occasional hunter-pioneer. Ten years later in 1800 a few outlying cabins or "stations" were located in the lower and upper parts of the valley. In 1810 while the extreme headwaters of the Levisa Fork were still unsettled, a population of from two to six persons to the square mile was resident in the lower part of the valley. At the same time a restricted portion of central Kentucky and eastern Tennessee many miles to the west showed from forty-five to ninety persons to the square mile.

At the end of the next decade, in 1820, the Big Sandy Valley was virtually all taken up by homesteaders or speculators, but the population did not average as much as six inhabitants to the square mile. During the next twenty years the growth of population was greatest in the lower part of the valley, where in 1840<sup>18</sup> it ranged from six to eighteen persons to the square mile. The reason for the change is found in the gradual opening up of the Ohio as the main route of travel to the Southwest, and the virtual abandonment of the old over-

1.

•••

land road—the Wilderness Trail. The head of the Big Sandy Valley continued to slowly increase in population, but the growth was largely that of the native born, while in the lower part of the valley the natural increase in the population was greatly augmented by the persistent homesteaders from the North.

#### NOTES TO CHAPTER IV

<sup>1</sup>Calendar Virginia State Papers, Vol. I, p. 265. Also First Report of Department Archives and History of West Virginia. V. A. Lewis, Vol. I, p. 111.

<sup>2</sup> Kentucky Land Grant Book 14, p. 266. John Rogers patent. Land Office, Frankfort, Kentucky.

<sup>8</sup> Hanson's Journal in Documentary History of Dunmore's War. Thwaites-Kellogg, pp. 11-133.

<sup>4</sup> Revolution on the Upper Ohio. Thwaites-Kellogg, pp. 13-14.

<sup>5</sup> Founding of Harman's Station. Connelley, pp. 27-35.

<sup>6</sup> Founding of Harman's Station. Connelley, pp. 68-69.

<sup>7</sup> Memoranda of the Preston Family, by John Mason Brown, pp. 1-31.

<sup>8</sup> Map of the State of Kentucky. Imlay, 1793.

<sup>9</sup> Barker's Map of Kentucky, 1795. Also Early Western Travels. Thwaites, Vol. III. French Map, "Des Estate Unis," 1804. Opposite p. 109.

<sup>10</sup> The Big Sandy Valley. Ely, pp. 11 and 12.

<sup>11</sup> (Original) Tax List for District No. 1 (Floyd County) of Mason County (1793), Archives Kentucky State Historical Society.

<sup>12</sup> Travels into Kentucky, Michaux, in Early Western Travels. Thwaites, Vol. III, p. 35.

<sup>18</sup> A Tour to the Western Country, Cuming, in Early Western Travels. Thwaites, Vol. IV, pp. 154-156.

<sup>14</sup> A Tour to the Western Country, Cuming, in Early Western Travels. Thwaites, Vol. IV, pp. 154-156.

<sup>15</sup> The Register, Kentucky State Historical Society, Vol. VI, No. 18, p. 102 (1908).

<sup>16</sup> Travels into the Arkansas Territory, Nuttall, in Early Western Travels. Thwaites, Vol. XIII, pp. 58-59.

<sup>17</sup> Travels in Virginia in Revolutionary Times. Edited by A. J. Morrison, Lynchburg, Virginia, 1922, pp. 108-109.

<sup>18</sup> United States Census Reports, 1790 to 1840.

102

### CHAPTER V

## **RELIGIOUS DEVELOPMENT**

Pioneers in every sense of the word, and profoundly religious, it was many years before the settlers of the Big Sandy Valley began the erection of their first church houses. Indeed, the first serious concern of these hardy people was to get enough dwelling houses-generally built of logs rough-hewn from the forest-to satisfy the growing demands of a rapidly increasing body of immigrants. Fortunately, a fine, old custom of the land and the time made churches something else than an absolute necessity. Every dwelling was in a sense a church, where daily prayers were said. Frequently large gatherings were held, either inside these residences during the inclement weather or outside in shady groves along the creeks or rivers when the elements were propitious. The first inhabitants of the Big Sandy Valley region were almost without exception Methodists, Baptists, and Presbyterians. Other denominations were scarcely represented.

THE EARLY METHODISTS

The Big Sandy River Circuit makes its first appearance in the Minutes of the Methodist

Church in 1809 when it is noted that the Rev. Benjamin Edge is appointed to this district, with James Ward, who was a middleaged man, presiding Elder. Cornelius McGuire. a local preacher, having preceded the Rev. Edge by a decade or more, was the first to introduce Methodism in the Big Sandy Valley. He came from Tazewell County, Virginia, with the first settlers prior to the beginning of the nineteenth century, and in company with seventy-five others settled on the Big Sandy River in that region which extends from where Pikeville now stands to the mouth of Johns Creek. a distance of thirty-five miles. The records show that the first Methodist Society was organized by Mr. McGuire at the house of Henry Stratton in 1796, and consisted of Cornelius McGuire and wife, William J. Mays and wife, Henry Stratton and wife, a number of the Lavnes, Johns, Auxiers, and others.<sup>1</sup>


It was about the time of the War of 1812 that the Big Sandy Circuit was established in the Southern province of the Methodist Church. One of the first ordained preachers to ride this circuit was Rev. Marcus Lindsay, who was a divine of talent and culture. He made a lasting impression throughout the region. Following him, about 1834, the Rev. William B. Landrum took up his duties among the people of this rough and sparsely settled country. In these early days Bishop Hubbard H. Kavanaugh preached many times in the lower part of the Big Sandy Valley. Other local preachers were Rev. R. D. Callihan, Methodist, who lived in Ashland; the Rev. James Pelphrey, Baptist, Johnston County; and the Rev. Wallace Bailey, Baptist, Magoffin County. All were notable preachers during the first half of the nineteenth century. The Rev. John Borders, Benjamin P. Porter, Andrew Johnson, George W. Price, and Goodwin Lycans, all Baptists, began their noteworthy backwoods service toward the close of the period covered by this history. Besides these preachers who lived in or rode the Big Sandy Circuit, there were a number of others, notably Burwell and Stephen Spurlock, who lived on Twelvepole Creek in Virginia, and the Rev. Philip Strother, a native of Carter County, Kentucky, who frequently came into the Big Sandy district to hold their preachings.<sup>2</sup>

It is said that one of the most eccentric of the early Baptist preachers was the Rev. Henry Dixon, who was quite as good a fiddler as a preacher. It was no uncommon thing to see him with his fiddle under his arm on his way to church. The fact that he always opened and closed his services with his own music in a country where music of any kind was indeed scarce, made him unusually popular. The life of the preacher riding the Big Sandy Circuit in the early days was an exacting one. For his outfit he had a good horse, saddle, bridle, a comfortable suit of clothes and a warm overcoat. Usually he was equipped with a pair of saddle-bags, in one of which he carried such changes of clothing as he needed, and in the other a small Bible and hymn-book. He lived with the people to whom he ministered, and was one of them in every way. His journeys, always lonely and fatiguing, took him through wild and unsettled regions. He stayed wherever night or storm overtook him, and no cabin was too small or poor to show him welcome and hospitality.

## REV. KAVANAUGH ON BIG SANDY

For many years the Little Sandy and Big Sandy Circuits were combined, and when the Rev. Kavanaugh, later Bishop Kavanaugh, first rode through this rugged and unsettled district, there were no established roads or other lines of communication. Nothing that could really be called a road existed between Lexington and Maysville or between the mouth of Big Sandy

106



Spinning yarn on the porches was a practice enforced by necessity from the earliest times. Many hand-made toverlets upward of a hundred years old are still to be found in the Big Sandy Valley.

Digitized by Google



L

and the settlements farther up the river. Trails and bridle paths only were to be found along the streams and rivers. The Sandy Circuit was large. It extended from the mouth of the Big Sandy River south to the headwaters in Pike County, and covered all the territory which is now included in Greenup, Lawrence, Boyd, Carter, Elliott, Morgan, Johnson, Martin, Flovd. Knott. and Pike counties. There were twenty-four preaching places, and each place had to be filled at least every four weeks. The work was divided between Bishop Kavanaugh and the Rev. Luke P. Allen, who was the senior preacher of the region.

It is interesting to note that no preacher of this early period considered his equipment complete without a small marking iron. This tool consisted of a sharp pointed iron rod about six inches long, and was used to mark a tree, generally a beech, at the fork of the road, so that there would be no difficulty in finding the route thereafter. This method of tree marking was in the nature of blazing, except that it was not done with a hatchet. It is amusing to learn that in many instances these godly men, preoccupied with their thoughts, either forgot to do their marking and so became lost, or marked their trees incorrectly, and thereby frequently confused themselves. There is many an incident on record where the preachers were entirely thrown off their regular route, or else were forced to double back on themselves, because of their failure to mark the trees correctly.

About the time that Mr. McGuire was engaged in completing the organization of the Methodist Society in the vicinity of lower Johns Creek, Mr. William Buchanan, a native of Pennsylvania, moved to the Big Sandy Valley and settled on the Kentucky side about sixteen miles above the mouth of the river. Buchanan post office still marks the locality. He was a Presbyterian and one of the earliest of this denomination in the section. The Rev. John Johnson succeeded the Rev. Edge in this district and organized a Methodist Society in the northern part of the Valley, where a church was built on a lot donated by Buchanan in 1846. Shortly thereafter another Society was formed at the house of Charles Riggs, one mile above the mouth of Big Sandy, close to the river bank, on land later owned by Rev. William Hampton. From 1813 to 1836 the dwelling of Mr. Riggs was used as a regular chapel. Subsequently the home of Rev. Hampton was used.

About the middle of the century a church was built jointly by the Methodists and Presbyterians.

In 1812 a Methodist Society was formed at John Burgess's, eight miles above Louisa. About the same time another was organized at the mouth of Paint Creek in the house which was later occupied by Moses Preston. Preaching was also held in the homes of Hezekiah Borders and Judge Borders. The Prestonsburg Methodist Society which was organized about this time was generally held at the home of Harry B. Mayo, and later at the home of Lewis Mayo. Soon thereafter a Society of Methodists was organized at Pikeville, and then at adjacent points along the river under the direction of ordained itinerant preachers, chief among whom was the Rev. Kavanaugh.<sup>3</sup>

## BAPTIST SOCIETIES AND CUSTOMS

Although the Methodists were undoubtedly the first to effect a permanent organization in the Big Sandy Valley, they were but slightly in advance of those settlers professing the Baptist faith. The United Baptists, as they were called, were composed of a large Association of local Societies: which were known as the Union, Big Blain, Paint Union, Open Fork of Paint Creek, George's Creek, Rockcastle, Silver Creek, Little Blain, Toms Creek, Prestonsburg, Zion, Hoods Fork, Mates Creek, and Burning Springs churches. Many of these infant Baptist Societies were formed very early in the nineteenth century. In this association of churches, the Rev. John Borders was one of the most active and able preachers. The Rev. William Wells, Cornwallis Bailey, James Pelphrey,<sup>4</sup> and James Williamson, who served from 1825 until after the middle of the nineteenth century, were co-laborers with the Rev. Borders.

These hardy preachers of a day now all but forgotten were strong-minded, picturesque characters. Their whole-souled, practical religion was thoroughly in keeping with the times and the region, and their visits were regarded as a treat, breaking the social monotony and isolation of log cabin life. To the pioneer, the circuit rider was the personification of faith, integrity, endurance and frugality. These selfevident traits, so much admired by all people, were brought out in the early preachers by the Big Sandy Circuit itself. The precipitous cliffs, the natural cane-brake, the flooded stream, the uncharted forest, the beasts of prey and the occasional stalking savage, all made for strength of character. Preacher and parishioner faring alike developed a strong unity of feeling.


110

The clothing of the settler for the most part was taken from the gray and red buck that roamed the hills. Articles of "home spun" were added to these, and gradually became more common. The bread, baked in an open fire, was simply made from corn meal, which had been beaten in a mortar by hand. The meat of the times was bear, venison, turkey, and squirrel. To these were added wild honey, tree or maple sugar, sorghum, and berries. Many of the settlers made their own liquor, which stood for the times as well as hospitality. Intemperance, however, was uncommon, and disorderly conduct almost unknown.

The early Baptists of the Big Sandy Valley, as elsewhere in the State, were distinguished by the titles Regular and Separate. The Separate Baptists were more extreme Calvinists than the Regular Baptists. They refused to adopt any creed or confession of faith, and were constantly changing in their doctrinal views. Although the Regular and Separate Baptists of Virginia and North Carolina finally adopted the Philadelphia Confession of Faith almost unanimously, thereby paving a way for an easy union between them, this did not occur in Kentucky. The freedom of many of the Baptists of early times may be

seen in a number of primitive customs which prevailed among them. Some of these were taken from other religious societies, and some were necessarily expedients of the times, which have since been improved upon or eliminated. The ceremony of "laying on of hands" was in common use among the early Baptists of Virginia and Kentucky, including the Big Sandy Valley. Probably several centuries old, it was logically the equivalent of extending the right hand of fellowship to persons after baptism, and has long since been discontinued. "The washing of the feet,"<sup>5</sup> still spoken of as "Feet Washing," was a common ceremony among the early Baptists of the Big Sandy Valley. The custom still persists. It prevailed to some extent among the Regular Baptists, but was practically a part of the ceremony among the Separate Baptists. In these early days, quarterly meetings were frequently held during the summer months, at which times all of the members of a certain group of churches would congregate at one place to enjoy an extended preaching. Besides affording a wide expression of religious feeling at a time when the Big Sandy Valley was but sparsely settled, these quarterly meetings formed a real and much needed social diversion for the young folks as well as their elders.

112





Within the Presbyterian church organization, the Synod of Virginia, listed, among others, the Presbytery of Transylvania. This backwoods province included the adjacent regions of eastern Tennessee, southwestern Virginia and the Big Sandy Valley. Though there were a few scattered Presbyterians in eastern Kentucky early in the nineteenth century, they were unable to form well organized churches. It was for this reason that the growth and expansion of the Presbyterian organization in the Big Sandy Valley region came many years after that of the Methodist and Baptist churches.<sup>6</sup>

### NOTES TO CHAPTER V

<sup>1</sup>History of Methodism in Kentucky. Redford. 1870. Vol. III, pp. 404, 440.

<sup>2</sup> The Big Sandy Valley. Ely, p. 24.

<sup>8</sup> Life and Times of Rev. H. H. Kavanaugh. Redford.

<sup>4</sup> History of Kentucky Baptists. Vol. II. C. H. Spencer, pp. 509-513.

<sup>5</sup> History of Kentucky Baptists. Vol. I. C. H. Spencer, p. 486.

<sup>6</sup> History of the Presbyterian Church in the State of Kentucky. Davidson, p. 81.

# CHAPTER VI

# SOCIAL AND ECONOMIC EXPANSION

# (1800 to 1850)

There is perhaps no other region in Kentucky which was as rapidly settled and as soon divided into county units for local self-government as the Big Sandy Valley. The reason for this is seen in the fact that the territory was from a topographic standpoint a veritable cul-de-sac which was easily held by the Indians long after they ceased to exercise control over adjacent regions. Years before the white man could enter the Big Sandy with security, the Bluegrass region to the west and southwest, as well as the mountainous districts to the east, were fairly developed. General Anthony Wayne's decisive stroke at Fallen Timbers in 1795, however, left the Indians broken and humiliated and caused them to withdraw permanently from the Big Sandy Valley, thereby throwing open for immediate settlement the last territory in which large tracts of excellent land close to the east could be procured for the taking.

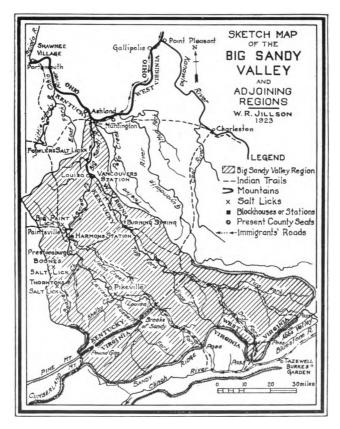
# THE BOUNDARY OF FLOYD COUNTY

At the date of its formation, in 1799, Floyd County<sup>1</sup> comprised the whole Big Sandy Valley and some adjacent area. It was the fortieth county created in Kentucky, and was named after Colonel John Floyd, the daring Indian fighter and surveyor.<sup>2</sup>

The boundary lines of Floyd County when first established were vague and uncertain both on paper and in the field. The eastern and southeastern limits coincided with that of Kentucky and Virginia, and hence involved questions which were greatly in dispute between the two States. These lines had never been surveyed with accuracy. Kentucky County, from which the State took its boundary, was considered to have the same territorial limitations as had been ascribed to western Virginia prior to the separation. The new State was generally regarded as lying west of the crest of the Cumberland Mountains and the Big Sandy River, but the exact location of the dividing ridges was unknown.

To eliminate border arguments which naturally grew out of this territorial uncertainty, the Kentucky Legislature in 1795 passed an act authorizing the Governor to take up the matter with the Governor of Virginia. This was done, and in due course each State appointed three commissioners clothed with authority to interpret the existing laws by settling the growing controversy by definitely locating the line. Difficulties of a large nature arose in the course of the deliberations of the joint commission which served to delay the final decision for several years.

At last a joint meeting was held at the forks of the Big Sandy in October, 1799.<sup>8</sup> There is an interesting tradition concerning the manner in which the Tug Fork was selected, thereby giving to Kentucky the greater part of the territory drained by the Levisa Fork and a part of that drained by the Tug Fork. It is said that the commissioners arrived at the point where Louisa now stands late in the day. Autumnal rains had been falling in the valley and both forks of the Big Sandy were rising. During the course of the evening it was decided that the boundary line should follow the largest fork of the Big Sandy. Throughout the night the Tug Fork rose steadily and in the morning it appeared to be a much larger stream than the Levisa Fork. The commissioners who were no doubt in a much better position to pass on the genial hospitality and appetizing refreshments



### MAP OF THE BIG SANDY VALLEY

The overland pioneers came up the Bluestone trail, and crossing over the divide, passed down the Tug, the Dry or Levisa Forks. Many went in over the Pound Gap from the Clinch River trails. Others came by boat down the Ohio and up the Sandy River to the neighborhood of Louisa.

Digitized by Google

of the pioneers of the valley, than they were on the size of the competing water sheds, decided that the Kentucky-Virginia boundary should lie in the waters of the Tug Fork.

What delightful conviviality followed this august determination is an open speculation, but it is known that the commissioners departed before the slow rising tide of the Levisa River reached the forks, and all too plainly told which was the largest fork of the Big Sandy River. Widespread good humor resulted when it was learned that the smaller of the two-the Tug Fork-was chosen as the Virginia boundary. Mountain land was the cheapest and most easily secured of all things at that time, and it was not until years afterward, when a part of Lawrence, all of Martin and the greater portions of Johnson, Floyd, and Pike counties were carved out of the territory so fortunately gained for Kentucky, that the real importance of the boundary decision became apparent. Had the decision been otherwise, the train of subsequent events must needs have been much altered and with it this history, for the greater part of the Big Sandy Valley would have remained a part of Virginia.

# DIVISION OF FLOYD COUNTY

This vast territory was later broken up into several counties, the largest of which is Pike, formed in 1821 out of part of Floyd and named for General Zebulon Pike.<sup>4</sup> Piketon at the juncture of the Levisa and Russell forks of the Big Sandy was the first county seat. Tradition has it that one of the early Pike county courts was also held in a private dwelling at the mouth of Shelby Creek. The earliest Pike County record (App. F.) says that the first court was held at the house of Spencer Adkins on Monday, March 4, 1822. Simeon Justice, James Roberts, Reuben Retherford, John Hunt and John Bevins were constituted the first justices of Pike County under appointment and seal of Governor John Adair. These locations were abandoned in 1825 and the present town of Pikeville was made the county seat.

Lawrence County<sup>5</sup> was erected out of parts of Greenup and Floyd in 1821, the sixty-ninth in order of formation. Louisa was made the county seat. It was at this little town at the forks of the Big Sandy that the westward currents of immigration from the north and the south met. The New England and Pennsylvanian pioneers came down the Ohio and up the Big Sandy, the Virginian and Carolinian settlers came over the mountains and down the Big Sandy. Louisa soon reflected a composite culture which was to stimulate its growth and last for many a generation. Lawrence County was named after Captain James Lawrence of the United States Navy, who in 1803 took such an important part in our Mediterranean engagements with the Tripoli pirates. As originally created, the county embraced what is now Lawrence County and certain other adjacent territories which later became parts of Boyd. Carter, Elliott, Morgan, Johnson, and Martin counties. The act designated as commissioners to select the site of a "permanent seat of justice" for the new county, John Rice, James Ward, Jr., Henry B. Mayo, Samuel May and David K. Harris. These commissioners having chosen the lands at the forks of the Big Sandy, where Louisa now stands, the Kentucky General Assembly established Louisa as the official county seat by an act effective December 11, 1922 The first trustees were Samuel Bell, Andrew Johnson, Isaac Bolt, Nimrod Canterberry, Andrew Chapman, Joseph R. Ward and Elisha Welmond<sup>6</sup>

In 1843 Johnson County was formed with its county seat at Paintsville, which had been an old trading-post called Paint Lick Station. It was the ninety-seventh county organized in Kentucky and was named in honor of Col. Richard M. Johnson. Parts of Flovd. Lawrence, and Morgan counties were assembled to produce Johnson County, which embraces within its territory the old Shawnee Village on Mudlick Creek. Many interesting Indian traditions cling to this part of the Big Sandy Valley. The earliest county record obtainable at Paintsville says: "At a Court held for the County of Johnson at the court house in the Town of Paintsville on the 3d day of June 1844. Present-Shadrick Preston, Elcana Howes, Constantine Conley, John Stafford and Frances A. Brown."

Boyd County was formed in 1860 out of parts of Greenup, Carter and Lawrence, with Catlettsburg as the county seat. It was the one hundred and seventh county and was named for former Lieutenant Governor Linn Boyd. Ten years later, in 1870, Martin County was organized from parts of Johnson, Pike and Floyd. It was named for Colonel John P. Martin, a distinguished and cultured gentleman of Prestonsburg. The county seat of Martin was originally known as Eden, but was later changed to Inez. Previous to 1779 the lower Big Sandy Valley had been a part of Mason County, which, having been formed in 1788,<sup>7</sup> was the easternmost part of the State when Kentucky was admitted into the Union in 1792.<sup>8</sup> At an earlier date this region was a part of Fincastle County, and later Kentucky County, Virginia. The latter county, destined soon to become the fifteenth State in the Union, was separated from Fincastle County by legislative action in December, 1776.

In Virginia, Buchanan, Dickenson and the northeastern portion of Wise counties constitute the headwaters of the Levisa. Russell and Pound forks of the Big Sandy River. In West Virginia, all of McDowell and the western parts of Mingo and Wayne counties are included within the Tug Fork basin. The first Mingo County Court was organized February 7, 1895, at Williamson, which was selected as the county seat. J. K. Anderson, James L. Deskins, and Alex Stafford were the Commissioners. Buchanan County, Virginia, was formed from parts of Tazewell and Russell counties, Virginia, in 1858. The county seat, Grundy, has always been located at the junction of Slate Creek and the Levisa Fork of the Big Sandy. A courthouse fire during the year 1885


destroyed all the early records of Buchanan County. Dickenson County, Virginia, was erected from parts of Russell, Wise, and Buchanan counties, Virginia, in 1880. Its county seat is Clintwood on the Pound River.

Wise County, Virginia, was established in 1856, being made up of parts of Russell, Scott, and Lee counties. Its county seat is the town of Wise, situated on the divide between the Cranes' Nest River, a fork of the Pound River, and the Clinch River. Wise County, Virginia, records of Monday, July 28, 1856, show that there were present at the formation of the first court, William Richmond, William Roberson, William H. Dean, Nicholas Horne, Jessee Davis, Joseph Eastep, James Buckhanan, Isaac Willis, S. H. Senter, George H. Gray, Jeremiah Powers, Hiram Riggs, James Holbrook, James H. McCov. Martin Kibern, John Creech, Daniel Short, John H. Vanover, Wm. Vanover, Charles E. Bond. Each of these men was formally commissioned a justice of the peace. On ballot, William Richmond was elected Presiding Justice of the first Wise County Court.

Wayne County, West Virginia, which includes a small portion of the lower part of the Big Sandy Valley adjoining the Ohio River, was formed from Cabell County in 1842 while

122

Digitized by Google



# WHIP SAWING" TIMBER

All of the lumber used in the first "frame" houses of the Big Sandy region was produced by "whip saw" methods. It took real men to produce lumber after this fashion. Had it not been for the fact that labor was relatively cheap it would have been quite impractical.



Digitized by Google

a part of the "Old Dominion." The town of Wayne on Twelve Pole Creek was made the county seat. Both the county and the town were named in honor of General Anthony Wayne of Fallen Timbers fame. In 1894 Mingo County, West Virginia, which contains within its borders a small part of the Tug Fork of Big Sandy, was established by the division of Logan County. This county was named for the Mingo tribe of Indians. Williamson on the Tug Fork of the Big Sandy near the mouth of Pond Creek is the county seat.

# EARLY LIVING CONDITIONS

The magnificent stand of broad-leafed timber throughout the Big Sandy Valley retarded for many years the agricultural development of the region. The settler found it necessary to clear his land before he could plant his crop. As early as 1807 cotton was more or less successfully raised along the Ohio River at the mouth of the Big Sandy Valley.<sup>9</sup> The principal crop, however, was corn, which on the deep, rich forest loam of this region was bountiful. Tobacco was raised for domestic purposes, as were many small grains and vegetables. During the early part of the nineteenth century a considerable export demand for ginseng root

developed. Many settlers thus became during spare time "ginseng hunters," with the result that thousands of dollars were in this manner added to the total income of the Valley. The wealthier immigrants, including the Grahams, Morgans, Johns and a few other families. brought their slaves with them from the plantations in old Virginia and used them with varying success on the new farms in the Big Sandy bottom near Prestonsburg. Slaverv flourished in the broad bottoms of the lower Big Sandy Valley and was instrumental in building up a considerable industry in tobacco.<sup>10</sup>

The virgin forests of the Big Sandy Valley were filled with all kinds of game during the first quarter of the nineteenth century. Bear existed in large numbers, and were killed by settlers who sold their hides to fur traders for a price which varied from \$1.00 to \$3.00.<sup>11</sup> These hides were held by the local dealers until a through trader bought them and flatboated them down the Big Sandy to the Ohio, thence up the river to Pittsburgh and to the northeast. Deer were plentiful throughout the country and wild turkey could be found at all points in the Valley, even to the mouth of the Big Sandy.<sup>12</sup> Both provided a staple and readily secured food for the settlers. Accounts were very commonly figured in English money as late as 1815, when one American dollar was worth six English shillings. School masters were employed privately by those who could afford them for their children. John Graham's account book shows that he employed one Thomas Lewis in 1812 at a salary of one English pound, sixteen shillings per month. This was at that time the equivalent of \$6.50 and was to be taken out principally in bacon and wool with only six shillings in cash. Money was scarce, goods were plenty, and school teachers, unfortunately, not much in demand.

In the early days Limestone, which later was re-named Maysville, was the only town of importance near the Big Sandy. It served as a clearing house for Big Sandy trade much the same as Catlettsburg and Ashland do at present. This little river town in the early part of the nineteenth century was indeed a real port, for through it passed all travelers who had as a destination Lexington or central Kentucky.<sup>13</sup> Many Cincinnati, Louisville and far west sojourners also stopped there. About 1815, Joseph Ewing began store-keeping a quarter of a mile above the mouth of the Big Sandy River on the Virginia side,<sup>14</sup> but this small establishment, coupled with a house or

two on the Kentucky side where Catlettsburg now stands, did not serve to hold much of the river trade. In 1815 Frederick Moore opened a store near the mouth of Big Sandy,<sup>15</sup> but many of the supplies needed by the settlers, especially in the upper part of the Valley, continued to be brought in on mule-back from Virginia over the headwaters of the Tug and Levisa forks, rather than down the Ohio and up the streams. About 1825, pole boating up the Big Sandy to bring supplies to the settlements near Prestonsburg and above, became a general practice. In 1837 a steamboat ascended the Big Sandy to Prestonsburg with importations from the East. The following day it took a pleasure party still farther up the river.<sup>16</sup>

# MINERAL RESOURCES

The early settlers of the Big Sandy Valley were but slightly aware of the great mineral wealth which lay at their door. Although natural gas had been known from rock-fracture seepages such as that at Warfield on the Tug Fork, and at other points on the tributaries of the Levisa Fork, nothing was done about it. The immense deposits of natural gas which have been developed and indexed in Eastern

126


Kentucky were not even dreamed of by the pioneers. Petroleum became known through a number of seepages, but its quantity and value, and the many uses to which it might be put were wholly unknown. The existence of coal was practically unknown until about 1830,17 and the vast quantities and excellent qualities of this fuel were, of course, never recognized during these early times. Salt was made from the several salt springs of the region, especially on the waters of Tug Fork near the Burning Spring, Paint Creek, Middle Creek and Beaver Creek. The Middle Creek springs, at which Daniel Boone wintered in 1767 and 1768, were well developed by 1795, and after 1800 supported a considerable local industry. There was a tradition through the land about the existence of silver and lead mines toward the headwaters of Paint Creek, which had been visited by one John Swift, it was said, as early as 1759. These mines, it was affirmed by Jennie Wiley and other returned captives, were known and had been used by the Indians from earliest times for the manufacture of lead bullets. But the early settlers of the Big Sandy were for the most part more concerned in proving up their new lands and hunting big game than they were in searching for these mythical deposits of

127

metal. Over a century has passed, and the exact location of these far-famed Swift mines is still unknown and shrouded in mystery.

# THE PIONEER AND HIS TIMES

In the year 1793 Edward Dobyns, Tax Commissioner of District No. 1 (Floyd County, then comprising the entire Big Sandy Valley and some adjacent territory) of Mason County, wrote just above his signature on the tax list:<sup>18</sup> "Coach and chariot wheels, other carriages with four wheels, carriages with two wheels, billiard tables and ferries, there is no such species of property within my district." Casually written in the probable fulfillment of his duties, this statement throws much light on the methods of transportation of the day. All journeys were made on horseback, a custom developed by necessity, which is still much in use in this region. As late as 1802 Judge John Graham brought from Mt. Sterling, Kentucky, on the backs of mules all of the wrought iron nails and window glass used in building his new home just below the mouth of Beaver Creek in the Big Sandy bottoms near the present village of Emma. This house was the first fine frame dwelling in the Big Sandy. It was



THE ''GRAHAM CASTLE''

It was the first fine house in the "Valley." John Graham built it on his homestead tract in the broad bottom of the Levisa Fork below the "Mouth of Beaver." It was completed in 1807. By 1898 it had fallen into such disrepair that A. N. Leslie tore it down.

a story and a half high and had seven rooms. Five years were required for its construction.

While the new home was being built, Judge Graham lived with his family nearby in a low log house close to the bank of the river. Here he opened the first store or trading post of the region in 1800. He prospered and in 1815 began a general banking business. Loans ranging from \$10.00 to \$1,000.00 in American money were made from his personal funds. The notes always fell due on Christmas or New Year's day. Judge Graham was very precise in keeping his store and banking records. From his old home-made calf-bound account book, still existent and in the hands of his descendants in Prestonsburg.<sup>11</sup> are given below the names of most of the pioneers of that part of the Levisa River. The period covered is from 1800 to 1820, and the original spelling of the names has been retained.

Adams, Ben Adams, William Adkins, Isom Adkins, Spencer Allen, Samuel Allen, William Allin, George Allin, Capt. Samuel Allin, Samuel Allin, William A

Amyx, Joseph Amyx, Peter Anderson, Micajah Armstrong, George Arnold, ——— Auxer, Christopher Auxer, Michael Auxer, Nathaniel Auxer, Thomas Auxor, Simon Baisden, John Baisden, John L. Banjay, George Banjoy, George Barnard, Valentine Barnet. Jesse Barnet, Nathaniel Beavers, Capt. Abram Beck, John Belsher, George Bench. Betsey Berry, George Bishop, George Blantonship, William Bloomer, Banjamin Bowman. Elijah Bradley. George Branham, John Brannum, David Breading, John Brown, Frances A.

Cains, Richard Calanry, James Campbell, William Cantirberry. ---Cecil, Kensey B. Chapman, I. Childers. Pleasant Christian. Thomas Clark. Reuben Click. John Closser, Leonard Cobourne, Edward Cobourne, Samuel Cockrell, William Coins, Richard Colier, Caiger Colier. Meshac Collier, Richard

### в

Brown, George Brown. James. Esq. Brown, John Brown, Robert Brown, Robt., Jr. Brown, Thomas Brown, Thomas C. Brumley, John Bryant. James Bunk, Christian Bunks. Joanna Bunton, Isaac Burchet, Armsted Burchet, Benjamin Burchet, Drury Burchet. John **Burchet**. Sudduth Turner Burchet, Thomas Burchit. Benjamin Burdin. Charles Burgess, William

С

Combs, Elizah Combs, Mason Combs, -----, Sr. Conley, Henry Conley. -Contra. Samuel Lain Cooper. Robert Cordell. William Cox. William Crabtree, Thomas Craig, Robert Crockett, John Crum, Adam Crum, Michael Crumm, Henry Cunning, James Curnutt, John

### D

Damron, John Damron, Joseph Damron, Lazarus Damron, Moses Damron, Moses, Jr. Damron, Richard Damron, Tazarus Dartar, Nicholas Darter, Henry Darter, John

Eastep, Cornelius Edwards, Merideth Elkins, James Elswick, Bradley Elswick, Camond Elswick, John, Sr.

Ferguson, William Fink, Daniel Fitzpatrick, Jacob Fitzpatrick, John Ford, Isaac Ford, Joseph

Gardner, Joseph Garrit, Elimalick Gent, Obediah George, Jenny Gerhart, Adam Gerhart, Felty Gibson, Archibold Davis, John Davis, Lachariah Dean, Job Dean, John DeLong, George Delong, George Denkins, James Doris, Zachariah Droddy, Ezekail Dunbarr, Alexander

### $\mathbf{E}$

Evans, John "Clutch" Evans, John "Sandy" Evans, Richard W. Evans, Thomas Ewing, Patrick

### F

Foster, Isaac Fraley, Isaac Franklin, John Frazer, Micajah Fugate, Josiah

### đ

Gilkey, Edward Graham, William Grant, Vincent Griffith, David Griffith, Robert Grills, Capt. John

н

Hackworth, John Hackworth. John Haddix, John Hager, John Hager, George Hail, Peter Hall, William Hambleton. David Hambleton, Thomas Hampton, Livingston Handshew, Andrew Hanna, Ebenezer Hansley, Daniel Hansley, James Harins, John Harman, Adam Harmon, Adam Harmon, Daniel Harper, Stephen Harris, David Kelsey Harris, James Harris, John

Jacobb, Walter Jacobs, William Jerome, Betsey Johnes, Thomas Johns, Thomas Johnson, Barnabass Johnson, John

Karr, Samuel Keaton, Barnet Keaton, William Kelly, Jesse Roberts Kendrick, Patrick Kessee, Richard Harris, Nancy Harris, William Hatcher, John Hatfield, Jeremiah Hatfield, Martha Hatfield, Sam Haws, Jenny Haws, John Haws, Osral Haws, Robert Haws, Samuel Haws, Samuel, Sr. Hays, John Hensley, George Herral, Nathan Herrall, William Hickman, Isaac Higgins, Capt. Robt. Hogg, James Holbrooks, Randoll Horn. Frederick Howes, Samuel

### J

Johnson, Thomas Johnson, Zachariah Jones, Isaac Jones, Samuel Justice, Johanan Justice, Thomas

## ĸ

Kesner, Jacob Kindrick, Patrick King, Elisha King, Isaac Kitchen, Andrew Lacey, James Lacey, John C. Lackey, Alexander Lain, James L. Larkin, Presley Lee, Richard R. Lewis, Benjamin Lewis, Christopher Lewis, Thomas  $\mathbf{L}$ 

Little, William Litton, Capt. Calob Luster, William Lycan, Hance Lycan, James Gooding, Esq. Lycan, Jerry Lycan, John Lycans. John

М

Mainer. Christopher Manes, Jacob Mankins, Walter Mann. William Mann. Samuel Manore. Peter Martin, David Martin, George Martin, William Mathews, Reuben Mault, Fanny Mault, Moses May, Daniel May, Samuel May, Thomas Mayler, James Mayo, Henry B. Mayo, Johnathan Mayo, Thomas Mayo, Wm. James Mayon, William I. McAlester, Jean McAlister, John McBroom, Joseph McBroom, William McCallay, Thomas McConnell, John M. McConnil, John McCoune, Isaac

McCoune, James McCoune, John McCoune, William McCowell, John McCoy, Samuel McCoy. Walter McCuyer, Solomon McGuire, John McGuyer, Cornelius McGuyer, Squire McGuyer, William Mead, Abrel Meed, Abral, Jr. Meed. Jesse Meed. Samuel Menix, Charles Millard. Abram Millrons, Michael Morgan, Col. David Morgan, William Morgans, Col. Hampton Morris, Benjamin Morris. Ezekail Morris, John Morris. Mrs. Marv Morrison, Daniel Morriss, Ben Murphy, Zepahariah Murry, Thomas

N

Nix, Elizabeth Nix, Sally

Osbourne, Sam

Osbourne, Thomas

**NT** - ------

Norman, Joseph

0

Owens, Owen, Sr. Owens, Thomas

Р

Pack, Samuel Patrick, Thomas Patton. Christopher Patton, Felix Patton, Henry Patton, James Patton, James, Jr. Patton, James, Sr. Patton, John Patton, Samuel Patton, William G. Perry, Arnal Pierce, Benjamin Pigg, James Pinson, Aaron Pinson, Allen

Ratleiff, James Ratleiff, Ruben Ratleiff, Stephen Ratleiff, William

Sellards, John Sellards, Samuel Shoemaker, Jacob Short, Samuel Simmons, John Sims, Martin Sisson, Charles Pinson, Henry Pinson, Jarrit Pinson, John Pinson, Thomas Pinson, Thomas, Jr. Pinson, William Powell, Cader Powell, Jacob Power, Hollaway Preece, Ruel Preston, Moses Preston, Nathan Priest, John Priest, Richard Prince, William

R

Ratleiffe, Silus Ratleiffs, Sarah W. Ratlieff, Richard Rice, Holeman

### 8

Sisson, Emanuel Skaggs, Charles Sloan, George Slusser, Jacob Smiley, Samuel Smith, Hardin Smith, Harry S-Continued

Smith, Joseph Smith, William Souders, Christian Southerland, Alexander Spears, Spencer Spears, Thos. Spurlock, Charles Spurlock, John Spurlock, Mathew Spurlock, Nathan Stafford, John Stalcop, Peter Starr, Coonrd Stephens, Gilbert Stratton, Harry Stratton, Harry, Esq. Stratton, James Stratton, John Stratton, Richard Stratton, Richard Stratton, Solomon Stratton, Tandy Sutherland, Alexander

т

Tackett, John Tackett, William Terry, Miles Thompson, John Tolar, Christopher Trimble, David Triplett, Thomas Turman, John Turner, Suddith

v

### Vaughn, Benjamin

Wallace, Timothey Ward, James Ward, James, Jr. Ward, James, Sr. Ward, John Ward, Solomon Weatherow, John Webb, George Webb, Wm. Weddington, Henry Wells, Wm. Wiley, Thomas Williams, Aldern

Young, Alexander Young, Charles W. Young, James Young, James, Esq. W

Williams, Hammon Williams, John Williams, Marion Williams, Masson Wilson, Harris Wilson, James Wilson, James Wilson, Robert Wireman, John Witten, Samuel Witten, Thomas Witten, Thomas, Sr. Witten, William Wyilei, Thomas


Y

Young, James, Jr. Young, John Young, Patrick Young, Robt.

# BIG SANDY ROADS

The early settlers of the Big Sandy Valley, traveling long distances by foot and horseback, principally over old Indian trails, gradually came to recognize the importance of establishing overland routes to the east and to the west. With the thought of placing themselves on a line of through traffic from the older settlements in Virginia to central Kentucky, there was outlined in the early part of the nineteenth century a transmontane route. This route came in over the gap of Levisa Fork, passed down the Big Sandy to the mouth of Paint Creek, and thence proceeded westward, crossing the Licking Valley through West Liberty and Hazel Green to Mt. Sterling and central Kentucky. Another route led from Mt. Sterling and Owingsville eastward through Grayson to Catlettsburg at the mouth of the Big Sandy, and thence on to the east, up the Ohio and Kanawha rivers.

The main or upper Big Sandy Road was connected by a route up Shelby Creek and Elkhorn to a road which came in from Richmond, following up the north fork of the Kentucky River, and led into the Pound River Valley through Pound Gap.<sup>19</sup> A great many



THE UPPER BIG SANDY

A characteristic old time view looking west up the Pound Fork from the home of John F. Skidham in Wise County, Virginia. Big Black Mountain is in the distant background. The best roads that the region afforded were found in broad bottoms of this type.

Digitized by Google

Digitized by Google

1

cattle were driven over these roads, which became well known to drovers and homesteaders who were on their way to the West. These roads were originally largely surveyed and constructed through Kentucky State funds, and thus portions of them frequently received the name of "State Road," which has persisted to the present. They were, however, never really good roads. Poorly graded, subject to floods, without bridges, and undrained, these through routes of travel, early proposed as main highways, were later abandoned. Falling into county control they were not maintained, and finally became almost impassable.

# HEBOES AND HOME FOLKS

The Big Sandy Valley, long recognized as a favorite Indian hunting-ground, was won through many a bloody encounter by as valorous a group of Englishmen as ever lived. The original settlers of the Big Sandy carried their axes in one hand and their rifles in the other as they went about their work in the field and forest. The women, inured to danger and hardship, early learned the lessons of heroic self-confidence and woodcraft. Is it any wonder then that in the years which were to follow, when the nation's honor was at stake in 1812 and 1814, and again in the Mexican War of 1846 and 1847, that the Big Sandy gave with a prodigal hand of its sons to assist in the winning of these struggles so important in the life and continental expansion of the new nation? Young men from the backwoods of the Big Sandy were strapped to the rigging of Commodore Perry's ships off Put-in-Bay, Lake Erie. September 10, 1813, and did deadly work when turned upon the British seamen. Others marched with Governor Shelby and reinforced General Harrison. They made the great victory in Canada at the Battle of the Thames. October 5, 1813, possible and closed the campaign in the Northwest.<sup>20</sup> Men and boys from the Big Sandy were again with Andrew Jackson at New Orleans, leveling their trusty long-barreled squirrel rifles on the massed British regulars. and so won that great though needless victory for American arms. Trained from boyhood to the rifle and a sparing use of ammunition in their native hills, is it any wonder that they everywhere distinguished themselves for bravery and accuracy of fire, until it was said that "no bullet from the gun of a Kentucky mountaineer failed to find its mark"?

The middle of the nineteenth century closes the romantic period in the settlement of the

Digitized by Google

Big Sandy Valley. All the Indian questions had been settled. The age-old control of the British had been overthrown, and the country had been opened to a peaceful settlement and development through the perseverance and heroism of the hardy backwoodsmen. At this time the distant rumbling of fratricidal strife had not yet penetrated this beautiful, though remote, part of Kentucky. Railroads threading the quiet valley with a sad combination of material advancement and social pollution were vet unknown. Labyrinthine coal mines beneath the unnamed hills, and countless oil and gas wells piercing the earth to its very depths had never been proposed. In 1850 the Big Sandy Valley of Kentucky, filled with a pure and virile American blood, was a region of good though plain living, unusual hospitality, and delightful mountain charm.

### NOTES TO CHAPTER VI

<sup>1</sup> See Appendix C. The Establishment of Floyd County, Kentucky.

<sup>2</sup> History of Kentucky. Collins. Vol. II, pp. 238-239.

<sup>8</sup> History of Kentucky. Kerr, Vol. I, p. 516.

<sup>4</sup> History of Kentucky. Collins. Vol. II, pp. 679-680.

<sup>5</sup> History of Kentucky. Collins. Vol. II, pp. 459-461.

<sup>6</sup>Big Sandy News. Vol. XXXVII, No. 52. Louisa, Kentucky.

<sup>7</sup> History of Kentucky. Collins. Vol. II, pp. 545-593. Also see Appendix B, The Division of Fincastle County and the Establishment of Mason County.

<sup>8</sup> Kentucky a Part of Virginia, Duke, in The South in the Building of a Nation. Vol. I, p. 248.

<sup>9</sup> Tour, Cuming, in Early Western Travels. Thwaites. Vol. IV. Cuming's Tour, p. 154.

<sup>10</sup> Tour, Cuming, in Early Western Travels. Thwaites. Vol. IV. Cuming's Tour, p. 154.

<sup>11</sup> Original Cash Book of John Graham, now in possession of Mrs. William Buck (Harris) Dingus, Prestonsburg, Ky.

<sup>12</sup> Letters from America, Flint, in Early Western Travels. Thwaites. Vol. IX. Flint's Letters, pp. 112-113.

<sup>13</sup> A Visit to North America and the English Settlements in Illinois, Welby, in Early Western Travels. Thwaites. Vol. XII, p. 214. Also Vol. III.

<sup>14</sup> The Big Sandy Valley. Ely, p. 20.

<sup>15</sup> The Big Sandy Valley. Ely, p. 21.

<sup>16</sup> History of Kentucky. Collins, Vol. II, p. 42.

<sup>17</sup> The Big Sandy Valley. Ely, p. 21.

<sup>18</sup> (Original) Tax List for District No. 1 (Floyd County) of Mason County, 1793. Archives Kentucky State Historical Society, Frankfort, Kentucky.

<sup>19</sup> Kentucky Mountains. Verhoeff, pp. 133-160.

<sup>20</sup> The Battle of the Thames. B. H. Young.

# APPENDIX

# $\mathbf{A}$

# REVOLUTIONARY WAB SOLDIERS IN THE BIG SANDY VALLEY, KENTUCKY<sup>1</sup>

# Floyd County, Kentucky

PENSIONERS UNDER THE ACT OF MARCH 18, 1818

Bouney, Joseph, privateVirginia	line
Caines, Richard, privateVirginia	line
Childres, Pleasant, privateN. Carolina	line
Ferguson, William, privatePennsylvania	line
Hopkins, Garner, privateNew York	line
Haney, William, privateVirginia	line
Jones, Gabriel, privateN. Carolina	line
Jacobs, Roby, privateVirginia	line
Jones, Ambrose, privateVirginia	line
Murray, Thomas, privatePennsylvania	line
Mullins, John, privateVirginia	line
Preston, Nathan, privateVirginia	line
Preston, Moses, privateVirginia	line
Stone, Cudbeth, privateMaryland	line
Smith, 3rd, John, privateVirginia	line
Sullivan, Peter, privateVirginia	line
Young, Alexander, privateS. Carolina	line

#### THE BIG SANDY VALLEY

# PENSIONERS UNDER THE ACT OF JUNE 7, 1832 (Began March 4, 1831)

Brown, Thomas C., cornet	.Virginia militia
Camron, James, private	
Connelly, Henry, captain of cavalry North	Carolina militia
Darten, Edward, private	Virginia line
Fairchild, Abina, private	
Harris, James, private	.Virginia militia
Hitchcock, Joshua, private	
Justice, Simeon, drummer	N. Carolina line
Moore, John, private	N. Carolina line
Pytts, Jonathan, private	N. Carolina line
Patrick, James, private	.Virginia militia
Porter, James, private	
Wadkins, Benedict, private	N. Carolina line
Wells, Richard, private	N. Carolina line

## PENSIONERS IN 1840<sup>2</sup>


Hall, Anthony	Preston, Elizabeth
Pitts, Mexico	Harris, Patey
Thacker, Reuben	Porter, John
Williams, Philip	Brown, Elizabeth
Henrel, Rebecca (widow)	Brown, Samuel
Justice, Amy	Regem, Samuel
Moore, Sally	

# PIKE COUNTY

Dailey, Dennis, private	.Virginia	line
Adkinson, James, private	.Virginia	line
Ford, Joseph, privateN.	Carolina	line
Jackson, James, privateN.	Carolina	line
Stipp, Moses, privateS.	Carolina	line
Trant, Christian		

# LAWRENCE COUNTY

Atkinson, David, private	Virginia line
Bates, William, private	
Burges, Edward, private	Virginia line
Brown, William, private	Virginia line
Blumer, Gilbert, private	New York militia
Cox, William, private	Virginia militia
Castle, Basil, private	Virginia line
Crum, Adam, private	N. Carolina line
Davis, Joseph, private	Virginia line
Hardwick, George, private	Virginia line



# A BIG SANDY CEMETERY

This old burial ground is located at the mouth of Dry Creek on Right Beaver Creek in Floyd County. In the early days it was quite a common custom in the Sandy Valley to build wooden shelters over newly made graves. This view of the Hall cemetery was taken in the middle eighties.

Digitized by Google

Lyon, William, private	.N. Carolina line
Lee, Samuel, private	Virginia militia
Lastey, John, private	Virginia line
Marcum, Josiah, private	.Virginia militia
Marshal, John, private	.Virginia militia
Norton, James, private	Virginia militia
Pratt. James. private	Virginia line
Perkins. George. privateN	. Carolina militia
Sexton, John, private	. Carolina militia
Ward, James, private	Virginia line
Wooten, Silas P., private	

### MEXICAN WAR VETERANS<sup>3</sup> WHO WERE

## RESIDENTS<sup>4</sup> OF THE BIG SANDY

#### VALLEY, KENTUCKY

John W. Keller, enrolled 3rd Sergeant; mustered in April 12, 1847, at Prestonsburg; mustered out August 5, 1848, at Newport.

Robert Brown, enrolled private; mustered in April 12, 1847, at Prestonsburg; mustered out August 5, 1848, at Newport.

Charles Foster, enrolled private; mustered in April 28, 1847, at Louisa; mustered out August 5, 1848, at Newport.

Elihu Hawkins, enrolled private; mustered in April 15, 1847, at Prestonsburg; mustered out August 5, 1848, at Newport.

Thomas D. Hart, enrolled private; mustered in April 19, 1847, at Prestonsburg; mustered out August 5, 1848, at Newport.

W. J. Whitley, enrolled private; mustered in April 12, 1847, at Prestonsburg; mustered out August 5, 1848, at Newport.

John H. Brown, enrolled private; mustered in April 28, 1847, at Louisa; died July 26, 1848, near mouth of Salt River, in Ohio River.

#### В

#### THE DIVISION OF FINCASTLE COUNTY, AND

## THE ESTABLISHMENT OF MASON

#### COUNTY, KENTUCKY

An act containing so much of every act or acts as ascertains the boundary of the State, and of the several counties.<sup>5</sup>

## 1776 STATE BOUNDARY

Approved February 25, 1777. From and after the last day of December next ensuing, the said county of Fincastle shall be divided into three counties, that is to say, all that part thereof which lies to the south and westward of a line beginning on the Ohio, at the mouth of Great Sandy Creek, and running up the same and the main or northeasterly branch thereof to the Great Laurel Ridge, or Cumberland Mountain; thence southwesterly along the said mountain to the line of North Carolina, shall be one distinct county, and called and known by the name of Kentucky.

## 1788 Mason

From and after the first day of May next, the county of Bourbon shall be divided into two distinct counties, that is to say: All that part of the said county lying northeast of a line to begin at the junction of Licking with the Ohio; thence up the main creek of Licking to the head thereof; thence a direct line to strike the nearest part of Russell County line; thence along the said line to Big Sandy, and down the same to the Ohio; thence down the Ohio River to the beginning, shall be one distinct county, and called and known by the name of Mason; and the residue of the said county shall retain the name of Bourbon.

## С

# THE ESTABLISHMENT OF FLOYD COUNTY, KENTUCKY

# An Act Forming a New County Out of the Counties of Fleming, Mason and Montgomery<sup>6</sup>

Section 1. Be it enacted by the General Assembly, that from and after the first day of June, 1800, all that part of the counties of Fleming, Montgomery and Mason, included in the following boundary, to-wit: Beginning at the mouth of Beaver Creek, near the narrows of Licking; thence north thirty degrees east to the Mason line; thence with said line to a point opposite the head of Little Sandy; thence a straight direction to the forks of Great Sandy; thence along the division line between this state and the state of Virginia to the headwaters of the main branch of Kentucky; thence down the same to the mouth of Quicksand; thence a straight line to the fifty-mile tree on the state road; thence along said road in a direction to Mount Sterling, to Blackwater; thence down the same to the mouth thereof; thence down Licking to the beginning, shall be one distinct county, and called and known by the name of Floyd. But the said county of Floyd shall not be entitled to a separate representation, until the number of free male inhabitants therein contained, above the age of twenty-one years, shall entitle them to one representative, agreeable to the ratio that shall hereafter be established by law.

Sec. 2. A court for the said county shall be held by the justices thereof, on the first Monday in every month, except the months in which the courts of quarter sessions are held, after the said division shall take place, in like manner as is provided by law in respect to other counties, and as shall be by their commissions directed.

Sec. 3. The justices to be named in the commission of the peace for the said county of Floyd, shall meet at the house of James Brown, in the said county, on the first court day after the said divisions shall take place, and having taken the oaths prescribed by law, and a sheriff being legally qualified to act, the justices shall immediately proceed to appoint and qualify a

#### APPENDIX

clerk, and fix on a place for holding courts in said county; then the court shall proceed to erect the public buildings in such place; and until such buildings are completed, shall appoint such place for holding courts as they may think proper, provided always, that the appointment of a clerk, and of a place for erecting the public buildings, shall not be made, unless a majority of the justices of the court of said county concur therein: but such appointment shall be postponed until some court day when a majority can be had: but the said court may appoint a clerk pro tempore. And it shall be lawful for the sheriffs of the counties of Fleming, Montgomery and Mason to collect and make distress for any public dues or officers' fees which shall remain unpaid by the inhabitants of the respective counties, at the time the division shall take place, and shall be accountable for the same in like manner as if this act had not been made, and the courts of the counties of Fleming, Montgomery and Mason shall have jurisdiction in all actions in law or equity that shall be depending before them at the time of the division; and shall try and determine the same, issue process, and award execution.

Sec. 4. The court of quarter sessions for the said county shall be held, annually, in the months of March, June, September and December, on the first Monday in each.

This act shall commence and be in force from and after the first day of June next.

Approved Dec. 13, 1799.

#### D

#### FIRST FLOYD COURT OF RECORD

Note—There is given herewith the earliest preserved record of court proceedings in the circuit and county of Floyd, which at the times included the entire Big Sandy Valley. This copy was made under the name of H. C. Stephens, Clerk of the Floyd Circuit Court, by W. C. Goble, D. C.

"At a Circuit Court held for the Circuit and County of Floyd at the house of William James Mayo in the town of Prestonsburg (the courthouse being lately destroyed by fire) on Monday the 18th. day of April 1808,

"Present The Honorable John Graham and Alexander Lackey Esqs. Assistant Judges.

"David Brown Gent. having made it appear to the satisfaction of the Court that he had obtained license to practice as an attorney at Law whereupon he qualified and took the oath prescribed by the act of the General Assembly in that case made and provided & hath leave to Practice in this Court.

"Abrham Beavers foreman, Jacob Slusher, Richard Priest, James Ratliff, Richard Ratliff, John Murphy, Richard Damron, Tandy Stratton, John Branham, John Hatcher, James P. Harris, Harris Wilson, Alexander Young, Thomas Brown, James Young and Robert Brown, were sworn and empanneled a Grand Jury of inquest for the body of this Circuit, who after having received a charge from William P Fleming Gent. retired to consult on their presentments, and after some time returned into Court and having made no presentments were discharged.

"Ordered that this court adjourn until tomorrow morning 9 O'Clock.

"John Graham." (Judge)

Page 1 Completed Orders Book—Floyd Circuit Court 1808-1818.

#### $\mathbf{E}$

#### FIRST PLAN OF PRESTONSBURG

Note—The following is an accurate copy of the official record relative to the location of the city of Prestonsburg. A photograph of this record is shown opposite page 150. As indicated below, this is a copy of the first record, which was lost when the first Floyd County Courthouse burned. The original spelling and punctuation have been retained. This survey was made originally on May 3, 1797, while the Big Sandy Valley was a part of Mason County. John Graham was at this time a Deputy Surveyor of Mason County, living near Prestons Station, which later became Prestonsburg:

# Deed Book "A," Page 66. Floyd County Records

A plan of a Town laid of on the north side Sandy River opposite the mouth of middle Creek, and to be known by the name of Prestonsburg as surveyed May 3rd 1797. by direction of Mayor Andrew Hood, Matthias Harman and Solomon Stratton Agents for the adventurers on Sandy under Col John Prestons The Town is divided into two parts, Grant the upper or that which lies above the branch consists Of 24 half acre lots, the lower part consists of 6 half acre lots the streets is 33 feet in width, running with 35° West along the river and the cross Streets North 55° East the lots are 444 poles in front and 18 poles in length. There is also surveyed adjoining s<sup>d</sup> Town 30 five acre lots in peralelograms the same direction with the streets and are of the following Dimensions. No. 1, 2, 3, 4, 5 & 6 are 86.86 9.21 Poles No. 7, 8, 9, 10, and 11 are 72.36 by 11.05 poles No. 12, 13, 14 are 75 by 10.68 poles No. 15 is 100 by 8 poles No. 16 is 91 by 8.79 poles No. 17 is 82 by 9.75 poles No. 18 is 100 by 8 poles No. 19 is 88 by 9.49 poles No. 1 & 2 in lower Town is 52.20 by 15.32 poles No. 3, 4, 5, 6 is 60 by 13.32 poles, No. 7, 8, 9, 10, 11 is 40 by 20 poles, and there is 14 half acre lots on the River side of the main street And a Twenty Acre lot on the upper end of the Town.

John Graham, D.S.M.C.

Floyd County September Court 1810.

Ordered that the Clerk of this Court record this plat of the town of Prestonsburg in his

150



#### FIRST MAP OF PRESTONSBURG

This plat was made and described by John Graham who acted as Floyd County Surveyor in 1810. It may be found in Deed Book "A," page 66, of the Floyd County Clerk's records.

Digitized by Google

office again as the former records were burnt. A Copy Rest: Wm. J. Mayo, C.F.C.C.

 $\mathbf{F}$ 

# March Court 1822. 1st Day STATE OF KENTUCKY PIKE COUNTY to-wit:

(Pike County Court Commenced)

Be it remembered that at the house of Spencer Adkins on Monday the fourth day of March in the year of our Lord one thousand Eight Hundred and Twenty Two, it being the first Monday in said month of March Semeon Justice, James Roberts, Rheuben Retherford, John Hunt, and John Bevins produced Commissions from under the hands of John Adair Governor of this Commonwealth of Kentucky with the seal of the said Commonwealth thereto affixed appointing them the said Semeon Justice, James Roberts, Rheuben Retherford, John Hunt, and John Bevins Justices of the Peace in and for said County of Pike and therefore the said Semeon Justice the first numbered in said Commissions before the said James Roberts the second numbered in said Commissions did on the Holy Evanglist of Almighty God took as well the oath to support the Constitution of the United States and of this State as the oath of Justice of the Peace together with the oath prescribed by the act of Assembly Entitled an act more effectually to surpress the practice of duelling and then the said Semeon Justice Administrated on the Holy Evangelist of Almightv God to the said James Roberts, Rheuben Retherford, John Bevins, and Hunt the persons in the said Commission as well to support the Constitution of the United States and of this State as the Oath of a Justice of the Peace together with the oath more effectually to surpress the practice of Dueling and thereupon a court was formed for the said County of Pike and now here at a Court held agreeable to the act of Assembly Establishing the County of Pike approved the nineteenth day of December one thousand Eight Hundred and Twenty one at the house of Spencer Adkins as aforesaid on Monday the fourth day of March (being the first Monday) therein anidominia one thousand Eight hundred and twenty two and in the thirtieth year of the Commonwealth of Kentuck.

> Present Semeon Justice, James Roberts, Rheuben Retherford, John Hunt, and John Bevins, Esqs. Gentlemen Justices.

# STATE OF KENTUCKY,

COUNTY OF PIKE..SCT.

I, W. A. May, Clerk of the County Court for the County and State aforesaid, certify that the foregoing is a true and correct copy of the order of the First County Court Held in Pike County on the fourth day of March, 1822, as appears on record in Pike County Court Order Book, Pages 1 and 2.

WITNESS my hand this 28th day of March, 1923.

W. A. MAY, Clerk.

By BESSIE RIDDLE, D. C.

#### NOTES ON APPENDIX

<sup>1</sup>Kentucky Pension List, 1812. Also A Census of Pensioners for Revolutionary or Military Services with their names, ages, and places of residence, as returned by the marshals of the several judicial districts under the act for the Sixth Census, 1841. Also Year Book of the Kentucky Society, 1896.

<sup>2</sup> History of Kentucky. Collins, Vol. I, p. 6.

<sup>3</sup> Taken from the Muster Roll of Company "E," 16th Regt. U. S. Infantry, Col. John W. Tibbatts, called into the service of the United States for the Mexican War, being one of the battalion of four companies organized in Kentucky, and officered by the President of the United States. Act of Congress, February 11, 1847, pp. 158-161 of Report of the Adjutant General of the State of Kentucky. Mexican War Veterans, pp. 158-160, Frankfort, 1889.

<sup>4</sup> Besides the seven soldiers named, there is good reason to believe there were other Big Sandians in the Mexican War. Due to the fact that their enlistment took place at points along the Ohio River, like Newport and elsewhere, it is impossible to trace them in the official records, either at Frankfort or Washington.

<sup>5</sup> Chap. CIII, Acts of the General Assembly of Kentucky, pp. 364, 365, 366, 367, 1797.

<sup>6</sup> Acts of Gen. Assembly of Ky., Chap. CXCI, pp. 282-283, 1799.

# **BIBLIOGRAPHY**

OF THE HISTORY OF THE BIG SANDY REGION PRIOR TO THE YEAR 1850

(125 Titles)

Alvord, Clarence W., and Bidgood, Lee: First Explorations of the Trans-Allegheny Region by the Virginians, 1650-1674. The Arthur H. Clark Co., Cleveland, 1912.

Arthur, T. S., and Carpenter, W. H.: *The History of Kentucky*. Lippincott, Grambo & Co., Philadelphia, 1854.

Barker, Elihu:

Map of the State of Kentucky from Actual Survey. Philadelphia, 1795.

Beckwith, H. W.:

French Explorations, 1673-1682. Illinois Historical Collections, Vol. I. Springfield, 1903.

Brown, John Mason:

Memoranda of the Preston Family. S.I.M. Major, Frankfort, Ky., 1870.

Butler, Mann:

A History of the Commonwealth of Kentucky. Wilcox, Dickerman & Co., Louisville, 1834. Butts, Charles:

Coal Resources and General Geology of the Pound Quadrangle of Virginia and Kentucky. U. S. Geological Survey Bulletin 541-F, 1914.

Cleveland, Catherine C.:

The Great Revival in the West—1797-1905. University of Chicago Press, 1916.

Collins, Lewis:

Historical Sketches of Kentucky. Lewis Collins (Pub.), Maysville, Kentucky, and S. A. and U. P. James, Cincinnati, 1850.

Collins, Richard H.:

History of Kentucky, 2 Vols. Collins & Co., Covington, 1882.

Colton, J. H.:

Map of Kentucky and Tennessee, 1856. Map of the United States of America, etc. New York, 1847.

Connelley, William Elsey:

The Founding of Harman's Station. The Torch Press, New York, 1910.

Cotterill, R. S.:

The Old Maysville Road, in Kentucky Magazine, Vol. I, No. 6, December, 1917.

History of Pioneer Kentucky. Johnson & Hardin, Cincinnati, 1917. Crandall, A. R.:

Coals of the Big Sandy Valley. Kentucky Geological Survey, Series III, Bulletin 4, 1905.

Preliminary Report on the Geology of Morgan, Johnson, Magoffin and Floyd Counties. Kentucky Geological Survey, Series II. No date.

Report on the Coal Beds of the Tug Fork Region, Martin and Pike Counties, Kentucky. Geological Survey, Series III. Report of Progress for 1908-09. Frankfort, 1910.

Croghan, George:

A Selection of George Croghan's Letters and Journals Relating to Tours into the Western Country, 1750-1765. Reprinted in Thwaites *Early Western Travels*, Vol. I.

Cuming, Fortescue:

A Tour to the Western Country, 1807-1809. Pittsburgh, 1810. Reprinted in Thwaites Early Western Travels, Vol. IV.

Davidson, Robert:

History of the Presbyterian Church in Kentucky. E. O. Jenkins, New York, 1847.

De Hass, Wills:

1

History of the Early Settlement and Indian Wars of Western Virginia. H. Hoblitzell, Wheeling and Philadelphia, 1851.

🕛 Drake, Daniel:

Pioneer Life in Kentucky. The Robert Clark & Co., Cincinnati, 1870.

Draper, Lyman C.:

Manuscript 5 C 38: Personal letter from Richard Apperson, dated Mt. Sterling, Kentucky, May 29, 1854. Archives Wisconsin Historical Society, Madison.

Duke, Basil W.:

Kentucky a Part of Virginia, 1606-1792, in The South in the Building of the Nation, Vol. I. Southern History Publishing Society, Richmond, Virginia, 1909.

Ely, William:

1

The Big Sandy Valley. Central Methodist, Catlettsburg, 1887. (A book of 500 pages, devoted chiefly to biographies.)

Evans, Estwick:

A Pedestrious Tour, 1818. Concord, New Hampshire, 1819. Reprinted in Thwaites Early Western Travels, Vol. VIII. Evans, Lewis:

An Analysis of a General Map of the Middle British Colonies, in America, etc. Philadelphia, 1755. Map published according to act of Parliament, June 23, 1855.

Filson, John:

Map of Kentucky, 1784.

Flint, James:

Letters from America, 1818-1820. Edinburgh, 1822. Reprinted in Thwaites Early Western Travels, Vol. IX.

Floyd County:

Floyd County Records in Archives Floyd County Court House, Prestonsburg, Ky., 18. Giles, Albert W.:

The Geology and Coal Resources of Dickenson County, Virginia. Virginia Geological Survey Bulletin No. XXI, 1921.

Graham, John:

Original Cash Book of John Graham of Prestonsburg, Kentucky. Graham Family Archives.

Green, Thomas Marshall:

The Spanish Conspiracy. The Robert Clark Company, Cincinnati, 1891.

Hale, John P.:

Trans-Allegheny Pioneers. Cincinnati, 1886.

Digitized by Google

Hall, James:

Pioneer Travels in Kentucky in Legends of the West. Philadelphia, 1832. Republished as Chapter IV, in Vol. XI of Historic Highways of America. The Arthur H. Clark Co., Cleveland, 1904.

Sketches of History, Life and Manners in the West, Vol. I. Harrison Hall, Philadelphia, 1835.

Harvey, Henry:

History of the Shawnee Indians, 1681 to 1854. Ephraim Morgan & Sons, Cincinnati, 1855.

Henderson, Archibald: The Conquest of the Old Southwest. The Century Co., New York, 1920.

Hill, Sam E.:

(See Report of the Adjutant General of Kentucky, 1889, under Kentucky.)

Hoeing, Joseph Bernard:

Coals of the Upper Big Sandy Valley and the Headwaters of the North Fork of the Kentucky River, Kentucky. Geological Survey, Series IV, Vol. 1, Part I, 1913. Oil and Gas Sands of Kentucky. Kentucky Geological Survey, Series III, Bulletin I, 1904. Hulbert, Archer Butler:

Boone's Wilderness Road, Vol. VI of Historic Highways of America. The Arthur H. Clark Co., Cleveland, 1903.
The Ohio River—A Course of Empire.
G. P. Putnam's Sons, New York and London, 1906.

Huntington, Webster P.:

Kentucky and the Perry Victory Memorial, in *Kentucky Magazine*, Vol. I, No. 5, November, 1917.

Imlay, Gilbert:

Map of the State of Kentucky, 1793.

A Topographical Description of the Western Territory of North America. 3rd Edition. London, 1797.

Jillson, Willard Rouse:

First Explorations of Daniel Boone in Kentucky in The Register of the Kentucky State Historical Society, Vol. 20, No. 59, May, 1922. Geologic Map of Kentucky, 1920.

Oil and Gas Resources of Kentucky. Kentucky Geological Survey, Series V, Bulletin I, 1919.

Oil Field Stratigraphy of Kentucky. Kentucky Geological Survey, Series VI, Vol. III, 1922. Jillson, Willard Rouse (Continued):

Paint Creek Pirate in Economic Papers on Kentucky Geology, Kentucky Geological Survey, Series VI, Vol. II. Paper No. XIII. Frankfort, 1921.

The Big Sandy Valley, in The Register of the Kentucky State Historical Society, Vol. 20, No. 60, September, 1922. Reprinted as A History of the Big Sandy Valley in the Ashland Daily Independent, Vol. XXVII, No. 243, pp. 1, 6 and 7, Sunday, October 15, 1922.

The Discovery of Kentucky, in The Register of the Kentucky State Historical Society, Vol. 20, No. 59, May, 1922.

The Migration of the Headwaters Divide of Right Middle Creek, Floyd County, Kentucky, in *Contributions to Kentucky Geology*, Kentucky Geological Survey, Series V, Bulletin IV, Paper No. VI. Frankfort, 1920.

Johnston, J. Stoddard:

First Explorations of Kentucky. Filson Club Publications, No. 13, Louisville, 1898. Kentucky from 1792 to 1865, in *The South* in the Building of the Nation, Vol. I. Southern History Publishing Society, Richmond, Virginia, 1909. Kentucky:

A Census of Pensioners for Revolutionary or Military Services. Blair and River, Washington, 1841.

Kentucky Pension Roll. A Statement, etc., of Floyd County, Kentucky. Bound, Printed Sheets, Archives Kentucky State Historical Society, Frankfort.

Kentucky Society Sons of the American Revolution. John P. Morton & Co., Louisville, 1896.

Laws of Kentucky. John Bradford, Lexington, 1799. Chapter CIII, Page 364, An Act approved February 25, 1797.

*Records of the Land Office.* New Capitol Frankfort, Kentucky.

The Register of the Kentucky State Historical Society. Twenty volumes, 1903-1922, Frankfort, Kentucky.

Report of the Adjutant General of the State of Kentucky. Mexican War Veterans. John D. Woods, Public Printer and Binder, Frankfort, 1889.

Tax List, Floyd County, 1793. Original Archives Kentucky State Historical Society, Frankfort. Kerr, Charles:

.

History of Kentucky, 5 Vols. Judge Charles Kerr, editor, W. E. Connelley and E. M. Coulter, historical writers. American Historical Society, Chicago and New York, 1922.

Mather, W. W.:

Report on the Geological Reconnoissance Made in 1838. A Kentucky State Document, printed in Frankfort, 1839.

McAfee, Robert B.:

A History of the Late War in the Western Country. Worseley & Smith, Lexington, 1816.

M'Cullough, Samuel:

Map of Kentucky, showing the three original counties, Fayette, Jefferson and Lincoln. Original drawing in Archives Kentucky State Historical Society, 1835-1870.

Mease, James:

A Geological Account of the United States. Birch & Small, Philadelphia, 1807.

Michaux, Andre:

Travels into Kentucky, 1793-1796. Reprinted in Thwaites Early Western Travels, Vol. III. Michaux, Francois Andre:

Travels to the West of the Allegheny Mountains, 1801-1803. London, 1805. Reprinted in Thwaites Early Western Travels, Vol. III.

Mitchell, S. Augustus:

Map of Kentucky and Tennessee, 1832.

Miller, A. M.:

Geology of Kentucky. Report of Geology and Forestry of Kentucky, Series V, Bulletin II, 1919.

Morrison, A. J.:

Travels in Virginia in Revolutionary Times. J. P. Bell & Co., Lynchburg, Virginia, 1922.

Munsell, Luke:

A Map of the State of Kentucky, also Parts of Indiana and Illinois, 1818.

(A Map of) *Kentucky* Reduced from Doct. Luke Munsell's large map of 1818, improved to the present time from authentic documents by the author. 1835.

Nuttall, Thomas:

Travels into the Arkansas Territory, 1819. Philadelphia, 1821. Reprinted in Thwaites Early Western Travels, Vol. XIII. Ogden, George W.:

Letters from the West, 1821-1823. New Bedford, Mass., 1823. Reprinted in Thwaites Early Western Travels, Vol. XIX.

Ohio:

Ohio Archeological and Historical Society, Vol. I. Columbus, 1900.

Parkman, Francis:

LaSalle and the Discovery of the Great West. Third Part. Little, Brown & Co., Boston, 1907.

Pendleton, William C.:

History of Tazewell County and Southwest Virginia, 1748-1920. W. C. Hill Printing Co., Richmond, Virginia, 1920.

Phalen, W. C.:

Description of the Kenova Quadrangle. U. S. Geological Survey, Folio No. 184, 1912.

Economic Geology of the Kenova Quadrangle. U. S. Geological Survey Bulletin No. 349, 1908.

Pownall, Thomas:

A Map of the Middle British Colonies in North America. First published by Mr. Lewis Evans, in 1755; and since corrected, etc., published by J. Almon, London, 1776. Redford, A. H.:

History of Methodism in Kentucky. Southern Methodist Publishing House, Nashville, 1868.

Life and Times of H. H. Kavanaugh. Nashville, 1884.

Ridpath, John Clark:

History of the United States. Jones Brothers, Cincinnati, 1877.

Robertson, George:

Scrap Book on Law and Politics, Men and Times. A. W. Elder, Lexington, 1855. (Archives, Kentucky State Historical Society.)

Schuchert, Charles:

Paleogeography of North America in Bulletin of the Geological Society of America, Vol. 20, pp. 427-606, Pls. 46-101. February 5, 1910.

Semple, Ellen Churchill:

American History and Its Geographic Conditions. Houghton Mifflin Co., New York and Boston, 1903.

Shaler, N. S.:

Kentucky, A Pioneer Commonwealth. Houghton Mifflin Co., Boston and New York, 1884. Smith, Z. F.:

History of Kentucky. Courier-Journal Job Printing Co., Louisville, 1892.

Spalding, M. J.:

Sketches of the Early Catholic Missions in Kentucky, 1787-1827. Louisville, 1844.

Sparks, Jared:

The Life of George Washington. Charles Toppan, Boston, 1844.

Speed, Thomas:

The Wilderness Road. Filson Club Publications, No. 2, Louisville, 1886.

Spencer, J. H.:

A History of Kentucky Baptists. J. R. Bams, Cincinnati, Ohio, 1885.

Spraker, Hazel Atterbury: *The Boone Family.* The Tuttle Co., Rutland, Vermont, 1922.

Stone, Ralph W.:

Coal Resources of the Russell Fork Basin in Kentucky and Virginia. U. S. Geological Survey, Bulletin No. 348, 1908.

Elkhorn Coal Field, Kentucky. U. S. Geological Survey, Bulletin No. 316, 1907.

Summers, Lewis Preston:

History of Southwest Virginia, 1746-1786. J. L. Hill Printing Co., Richmond, Virginia, 1903.

Thwaites, R. G.:

Early Western Travels, 1748-1846. A Series of Annotated Reprints in 32 Volumes. The Arthur H. Clark Co., Cleveland, 1904-07:

Vol. I. Croghan's Tours into the Western Country.

Vol. III. Andre Michaux's Travels.

Vol. III. F. A. Michaux's Travels.

Vol. IV. Cuming's Sketches of a Tour.

Vol. VIII. Evans' Pedestrious Tour.

Vol. IX. Flint's Letters from America.

Vol. XII. Welby's Visit to North America.

Vol. XIII. Nuttall's Travels.

Vol. XIX. Ogden's Letters.

On the Storied Ohio. A. C. McClurg & Co., Chicago, 1903.

Revolution on the Upper Ohio, 1775-1777. Wisconsin Historical Society, Madison, 1908. Thwaites, Reuben Gold, and Kellogg, Louise Phelps: Documentary History of Dunmore's War.

1774. Wisconsin Historical Society, Madison, 1905.

Venable, W. H.:

Beginnings of Literary Culture in the Ohio Valley. Robert Clark & Co., Cincinnati, 1891.

Verhoeff, Mary:

The Kentucky Mountains. Filson Club Publications No. 26, Louisville, 1911.

The Kentucky River Navigation. Filson Club Publications No. 28. Louisville, 1917.

Welby, Adlard:

A Visit to North America and the English Settlements in Illinois, 1819-1820. London, 1821. Reprinted in Thwaites Early Western Travels, Vol. XII.

Wentworth, Chester K.:

Russell Fork Fault of Southwest Virginia. Journal of Geology, Vol. XXIX, No. 4, pp. 351-369, May-June, 1921, and also Russell Fork Fault in Virginia Geological Survey, Bulletin No. XXI, pp. 53-67, Charlottesville, 1921. West Virginia:

First Report, Department of Archives and History of West Virginia. V. A. Lewis, Charleston, 1906.

Withers, Alexander Scott:

Chronicles of Border Warfare. Edited by Thwaites, R. G., and Draper, L. C. The Robert Clark Company, Cincinnati, 1895.

Young, Bennett H.:

The Battle of the Thames. Filson Club Publications, No. 18, Louisville, 1903.

Digitized by Google

.

The End

# INDEX

### A

	LURA
Adair, Gov. John	
Adams, John	
Adkins, Spencer	
Alexandria, Virginia	48
Allegheny Formations	17
Allegheny Frontier	
Allegheny Mountains	49
Allen, Rev. Luke P	107, 125
Alley, Robert	47
Anderson, J. K.	
Appalachian Coal Field	
Appalachian Mountains	
Apperson, Hon. Richard	53
Arthur, Gabriel	
Ashland, Kentucky	
Augusta County, Virginia	
Auxiers, The	

#### B

.

.

Bailey, Cornwallis 10
Baltimore 99
Baptists
Batson, Mordecai
Batts, Capt. Thomas
Beaver Creek
Bell, Samuel
Bevins, John118
Big Bone Lick 60
Big Sandy 16
Big Sandy, Bibliography of154, 155, 156, 157, 158, 159
160, 161, 162, 163, 164, 165, 166, 167, 168
Big Sandy Circuit103, 104
Big Sandy, Pioneers of129, 130, 131, 132, 133, 134, 135
Big Sandy Region
Big Sandy River

INDEX

.

	Page
Big Sandy Roads	
Big Sandy Trail	66
Big Sandy Valley15, 27, 31, 38, 3	9, 40, 41
Blackburn	47
Blair, Thomas	75
Blue Grass Region	18, 54
Blue Ridge Mountains	
Blue Stone River	
Boarders, The	85
Bolt, Isaac	119
Bond, Charles E	
Boone, Daniel	94
Boone, Judge Jessie Bryan	
Borders, Hezekiah	
Borders, Rev. John	105, 110
Bouquet, Colonel	63
Boyd	120
Braddock, General	59
Braxton, Carter	
Breaks of Sandy	2, 33, 48
British	65
Browns, The	85
Buchanan, James	
Buchanan, William	108
Buchanan County, Virginia	
Burgess, John	109
Burning Fork of Licking	
Burning Springs	62

### С

Cabell County, West Virginia		.122
Callihan, Rev. R. D		105
Camp Frederick		61
Campbell, Colonel		66
Canada		
Canterberry, Nimrod		.119
Catlettsburg, Kentucky25,	93,	136
Cenozoic Era		22



INDEX

Page
Cenozoic Time 25
Chapman, Andrew
Cherokee15, 29, 39, 61
Cherokee Indians
Chickasaw Indians
China
Chiswell Fort 98
Cincinnati125
Cincinnati Island18
Clark, George Rogers 72
Clinch River22, 44, 61, 80
Clinch River Valley66
Coal Measures17, 18, 24
Colvin, A. M 94
Conemaugh Sediments 17
Corbin, Richard 75
Cornstock, Chief65
Cornwallis 69
Creech, John122
Cretaceous Period 25
Cumberland Gap
Cumberland Mountain 16
Cumberland Plateau 16
Cumberland River Valley 50

#### D

Damrons, The	
Dandridge, Hite	77
Danville, Kentucky	72
Davidson, J. M	81
Davis, Jessee	122
Dean, William H	122
DeGardoqui, Don Diego	69
Delaware	
Deskins, James L	121
Devonian Limestones	
Dickenson County, Virginia	20, 21

173



INDEX

	Page
Dinwiddie, Governor	45
Dixon, Rev. Henry	105
Dobyns, Edward	128
Draper	78
Drapers Massacre	59
Drapers Meadows	59
Dry Fork	54
Dublin, Ireland	99
Dunmore, Lord	75, 76

#### Е

Eastep, Joseph	122
Eastern Coal Field	19
Edge, Rev. Benjamin	104, 108
Elk Fork of Licking River	23
Elkhorn Creek	20, 43
Europeans	50
Events, International	58
Ewing, Joseph	

#### F

Fallam, Robert	8
Fallen Timbers68, 12	3
Fincastle9	9
Fincastle, Division of14	3
Fincastle County, Virginia	1
First Explorations 3	7
Fleming, Col. William 7	7
Florida 1	9
Floyd, Col. John	5
Floyd County, Kentucky21, 51, 54, 82, 85, 86, 94, 11	5
Floyd County, Boundary of11	
Floyd County, Division of11	8
Floyd County, Establishment of14	5
Floyd County Records15	
Floyd County Residents (of 1793) 87, 88, 89, 90, 91, 9	
Floyd Court Records14	

INDEX

#### Page

.

Fort Pitt	49
Fowler, James	55
France	69
Frankfort, Kentucky	84
Franklin, Dr. Benjamin69,	71
French, The	63
French and Indian War58,	63
Frey, John	52

#### G

Gist, Christopher	43
Graham, Judge John	81, 82, 125, 128, 129
Grahams, The	
Grayson, Kentucky	
Great Britain	63
Great Lakes	37
Greenup County, Kentucky	
Greenville, Ohio	

#### н

Hampton, Rev. William	108
Hanging Rock	
Hanson, Thomas	77
Harmon	78
Harmons, The	85
Harmon's Station	67, 79, 81
Harris, David K	119
Harrisses, The	85
Harrison, General	138
Hawes, Robert	
Hazel Green, Kentucky	136
Hazlitt	47
Henderson, Col. Richard	55
Hennepin, Father	40
Henry, Governor Patrick	
Holbrook, James	
Holston River61,	63, 66, 80, 98

INDEX

	Page
Horn, Nicholas	122
Howard, John	40
Howard, Josiah	41
Hunt, John	

#### I

Imlay, Gilbert	56
Indian, Advent of	29
Indian Outrages	67
Ingles, Mrs. Mary	59
Ingles, William	60
Intrigues, Spanish	68
Ireland	47

#### J

Jackson, Andrew	
James River.	37
Jay, John	
Jillson, Willard Rouse	
Johns, The	
John's Creek	
Johnson, Andrew	
Johnson, Col. Richard M	120
Johnson County, Kentucky	21, 34, 42, 50, 67, 119
Joliet, Louis	
Justice, Simeon	

#### K

Kanawha River	
Kavanah, Rev. Hubbard H	105, 106, 109
Kentucky	15
Kentucky, Discovery of	39
Kentucky County, Virginia	
Kentucky Legislature	
Kentucky River	
Kentucky River, North Fork of	
Keys Creek	

٠

. Digitized by Google

INDEX

# Page Kibern, Martin 122 King George of England 70 Knox, James 77

#### L

Lackey, Alexander	
Lackeys, The	
Landrum, Rev. William D	
LaSalle	
Lawrence County, Kentucky	
Laynes, The	
Leslies, The	
Letcher County, Kentucky	
LeVisa	42
LeVisa	20, 21, 23, 67, 116, 136
Lewis, Col. Andrew	46, 61, 62, 64
Lewis, Thomas	
Lexington, Kentucky	
Lindsay, Rev. Marcus	104
Little Sandy Valley	
Log Cabin Struggle	75
Logan County, West Virginia	
London, Tower of	
Londonderry-Irish	
Lord Dunmore Campaign	77
Lord Dunmore's War	64
Lost Appalachia	
Lost Cave	
Louisa, Kentucky	24
Louisa River	29, 42
Louisville, Kentucky	
Lycans, Goodwin	105

#### М

Magoffin County, Kentucky	21
Marcums, The	85
Marquette, Father James	37
Marrs, The	85
Martin, Col. John P66, 1	

INDEX

	Page
Maryland	
Mason County83,	85, 121, 128, 144
Mason County, Establishment of	144
May, Samuel	
Mayo, Harry B	109
Mayos, The	85
Maysville, Kentucky	
McClintock	
McCoy, James H	122
McCray, Roderick	
McDowell County, West Virginia	121
McGuire, Cornelius	
Mesozoic Time	
Methodist Society	103, 104, 109
Middle Creek	
Middle Ordovician Period	18
Mineral Resources	
Mingo	
Mingo County, West Virginia	
Miro, Governor	
Mississippi Navigation Proposals	70
Mississippi River	
Mississippi Valley	
Mississippian Limestones	
Mitchell's Map	43
Moneton Indians	
Montreal	
Moore, Frederick	
Morgan County	
Morgans, The	
Mound Builders	27, 28, 29
Mt. Sterling, Kentucky	
Mudlick Creek	
Muskingum	63

#### N

Need	ham, James38,	39
New	England1	18
New	Jersey	97



INDEX

#### Page

New Orleans			1	138
New River	39,	44,	63,	98
New York		.29,	37,	97
Niagara				
Normal				
North Carolina				18
Nuremburg Map				30
Nuttall, Thomas				

#### 0

Ocaneechee Indians	. 39
Ohio	. 30
Ohio Land Company	43
Ohio River16, 39	, 65
Old Dominion81,	123

#### Р

Paint Creek	
Paint Creek Uplift	
Paint Lick Station	120
Paintsville	24, 78
Paris	
Past Paleozoic Uplift	
Pelphrey, James	<b>1</b> 10
Pennsylvania	46, 59, 63, 97
Permian Period	
Perry, Commodore	
Philadelphia	95, 99
Piedmont Belt	
Pike County, Kentucky	
Pikeville, Kentucky	
Pine Mountain19	), 20, 22, 24, 32, 33, 43, 45
Pinsons, The	
Pittman, William	
Pittsburgh	
Point Pleasant	
Pond Creek	

	Page
Porter, Benjamin P	_105
Portsmouth, Ohio	. 39
Potomac River	63
Pottsville Sediments1	7, 22
Pound Gap17, 20, 22, 31, 3	3, 43
Pound River20, 2	2, 44
Powell River	_ 98
Prehistoric Man	26
Preston, John8	1, 82
Preston, Moses	109
Preston, Col. William	6, 82
Prestons, The	85
Preston's Station	81
Prestonsburg23, 81, 82, 83, 124	, 126
Prestonsburg, Plan of	149
Price, George W	-105
Pulaski County, Virginia	61

#### Q

Quebec	 37
Quebec	 3

#### R

Religious Development	103
Renfro, Mrs	47
Retherford, Reuben	
Revolution, The	83
Revolutionary War Soldiers	141
Revolutionary War	
Rice, John	117
Richmond, Kentucky	
Richmond, William	
Riggs, Charles	
Riggs, Hiram	
Right Middle Creek	
Roberts, James	
Roberts, Philip	
Robertson, William	
Russell, Capt. William	

Digitized by Google

#### Page

•

Russell	County, Virginia	121
Russell	Fork32,	44
Russell	Fork Falls	22
Russell	Fork Fault	20

#### s

	Salley, John Peter		40
	Salt Lick Creek		55
	Salt Licks		35
	Sandy Creek Expedition	_45,	63
	Sandy Creek Voyage	_60,	61
	Scioto River39, 43,	59,	67
	Sebastian, Judge Benjamin		72
	Senter, S. H		122
	Settlements, The Lower		93
•	Sevier, Colonel		66
	Shawnee15, 29, 34, 46, 59,	63,	80
	Shawnee Cave		51
	Shelby, Governor		138
	Shelby, Col. Isaac	_65,	66
	Shelby Creek		136
	Shelby Gap		55
	Shenandoah River		98
	Short, Daniel		122
	Skaggs, Henry		78
	Skaggs, James		78
	Smith, Enoch		76
	Sounding Gap		31
	Southern Appalachians		
	Spain	_69,	71
	Spur, Richard		76
	Spurlock, Burwell		105
	Spurlock, John		81
	Spurlock, Stephen		105
	Stafford, Alexander		
	Staley		47
	State Boundary	!	144
	Stratton, Henry		104

•

	Page
Strother, Rev. Philip	
St. Lawrence	
Swift, John	47, 48, 49, 63, 75, 127
Swift's Silver Mines	

#### т

Tazewell County, Virginia	
Tennessee	30, 38, 70
Tennessee River	58, 99
Thompson, Samuel	75
Thompson, William	55
Toledo	68
Tonti, Captain	40
Toteroy (river)	
Trail, Immigrant	
Trenton	18
Tug Fork20, 35, 42, 6	2, 85, 116, 121
Twelvepole Creek	
Twetty, Captain	55

### U

United	States	70	ļ
--------	--------	----	---

#### v

Vancouver	80
Vancouver's Station	84
Vanover, John H	122
Vanover, William	122
Vergennes	71
Virginia16, 18, 29, 40, 46, 49, 59, 97, 1	21

#### w

Walker, Felix	55
Walker, Thomas	75
Walker, Dr. Thomas29,	
Walkers, The	
Ward, James J1	



INDEX

	rage
Ward, Joseph R	
Warfare, Border	58
Warfield	35
Warriors' Trail	40
Washington, George	52, 53, 59, 61, 75
Wayne County, West Virginia	
Wayne, Gen. Anthony	
Weddingtons, The	85
Weed, Isaac	
Wells, Rev. William	
Welmond, Elisha	
West Indies	19
West Liberty, Kentucky	
West Virginia	16, 38, 46
Wilderness, The	15
Wilderness Road	
Wiley, Jennie	
Wiley, Thomas	67
Wiley Massacre	
Wilkerson, John	<sup>·</sup> 76
Wilkinson, Gen. James	
Williamson	121, 123
Williamsons, The	85
Willis, Isaac	
Wise County, Virginia	
Wood, Col. Abraham	

#### Y

Yadkin R	iver	54
Yorktown		69

-

183

## Digitized by Google

. Digitized by Google

Digitized by Google

ł

-----

.

Digitized by Google

Digitized by Google

.

-

Digitized by Google

,

Digitized by Google

